

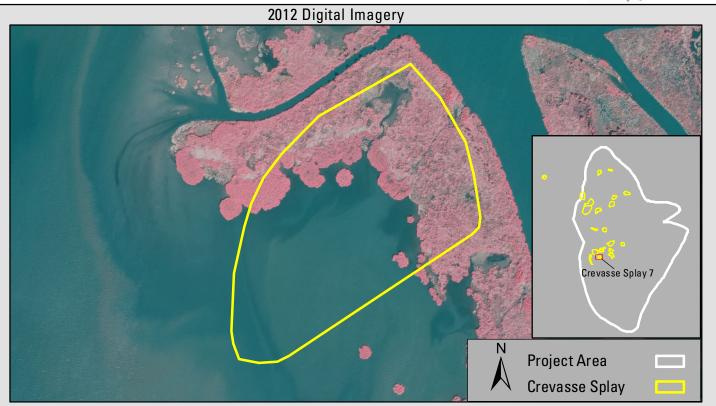
New Orleans Regional Office

## Delta Wide Crevasses (MR-09) Splay 7 Coastal Wetlands Planning, Protection and Restoration Act

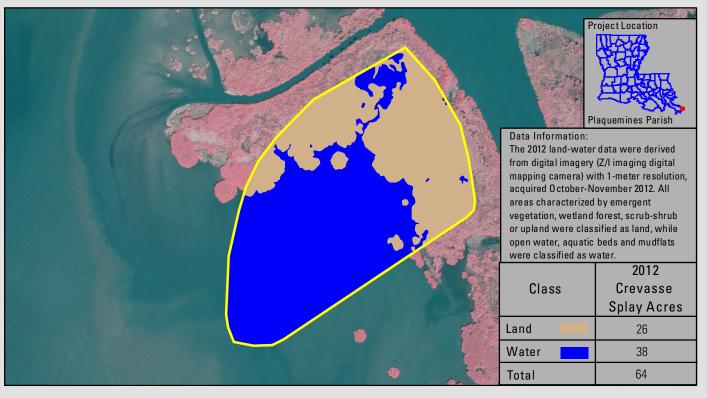
2012 Digital Imagery and Land-Water Classification

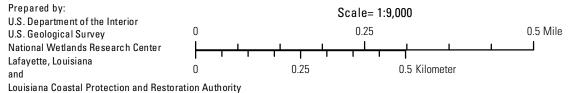






2012 Land-Water Classification





Federal Sponsor: National Marine Fisheries Service



Map ID: USGS-NWRC 2013-02-0017