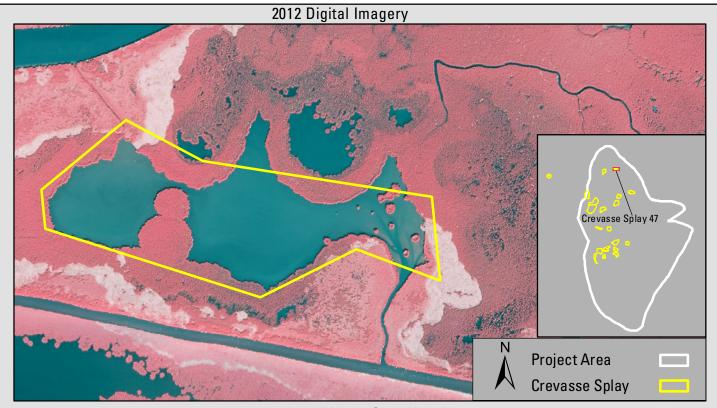


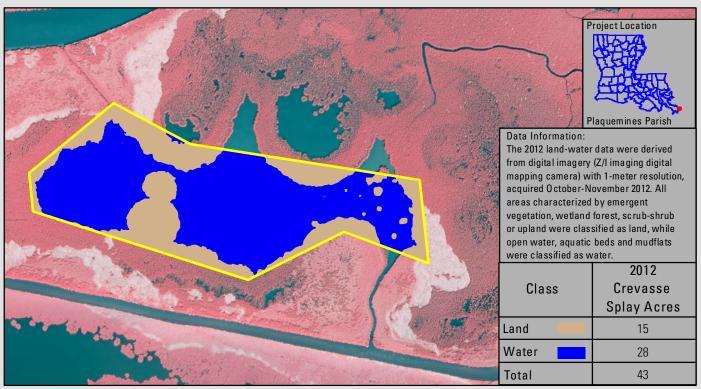
Delta Wide Crevasses (MR-09) Splay 47 Coastal Wetlands Planning, Protection and Restoration Act 2012 Digital Imagery and Land-Water Classification





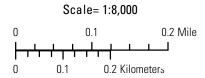






Prepared by:
U.S. Department of the Interior
U.S. Geological Survey
National Wetlands Research Center
Lafayette, Louisiana
and

Louisiana Coastal Protection and Restoration Authority New Orleans Regional Office



Federal Sponsor: National Marine Fisheries Service



Map ID: USGS-NWRC 2013-02-0030