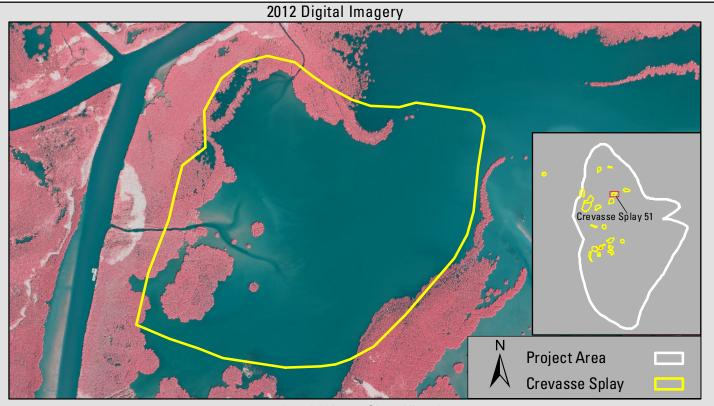


Delta Wide Crevasses (MR-09) Splay 51 Coastal Wetlands Planning, Protection and Restoration Act

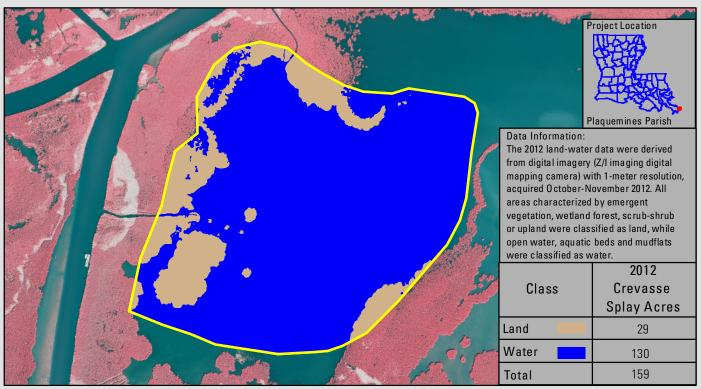
2012 Digital Imagery and Land-Water Classification








2012 Land-Water Classification



Prepared by: U.S. Department of the Interior U.S. Geological Survey National Wetlands Research Center Lafayette, Louisiana and

Louisiana Coastal Protection and Restoration Authority New Orleans Regional Office



Federal Sponsor: National Marine Fisheries Service



Map ID: USGS-NWRC 2013-02-0031