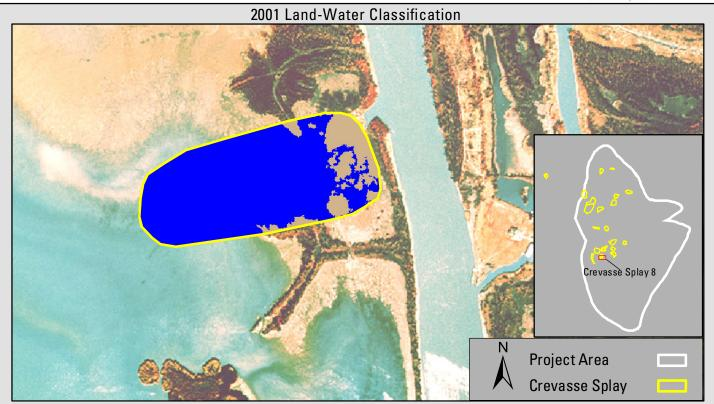
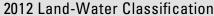


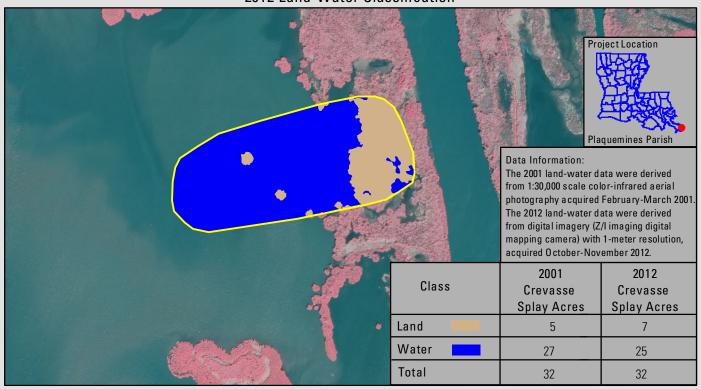
## Delta Wide Crevasses (MR-09) Splay 8 Coastal Wetlands Planning, Protection and Restoration Act 2001 and 2012 Land-Water Classifications

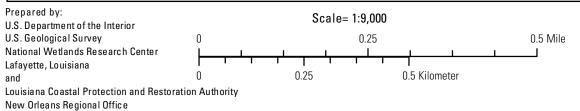












Federal Sponsor: National Marine Fisheries Service



Map ID: USGS-NWRC 2013-02-0040