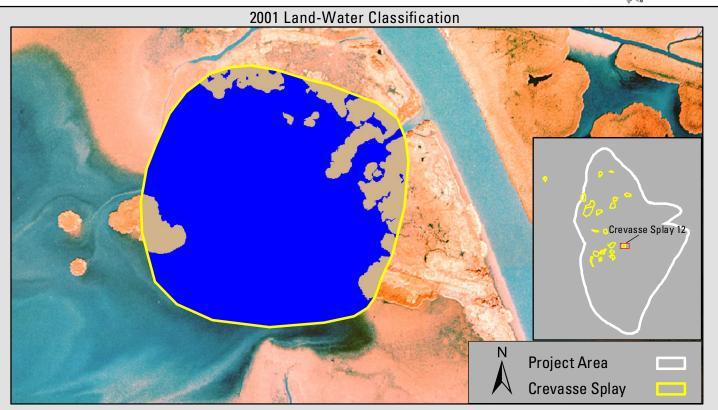
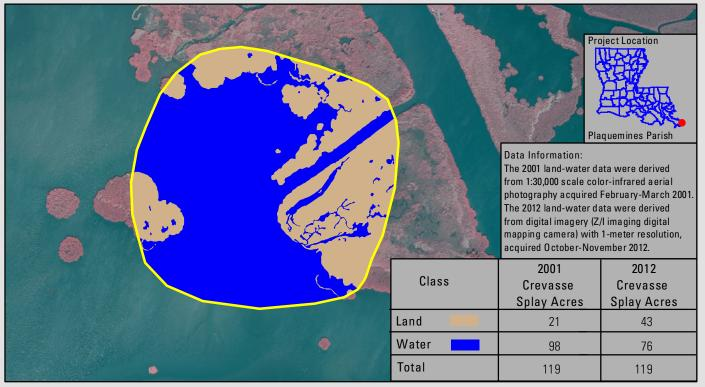


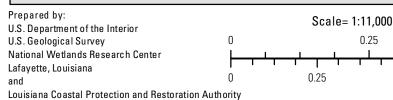
Delta Wide Crevasses (MR-09) Splay 12 Coastal Wetlands Planning, Protection and Restoration Act 2001 and 2012 Land-Water Classifications











New Orleans Regional Office

Federal Sponsor: National Marine Fisheries Service

0.5 Mile

0.5 Kilometer



Map ID: USGS-NWRC 2013-02-0043