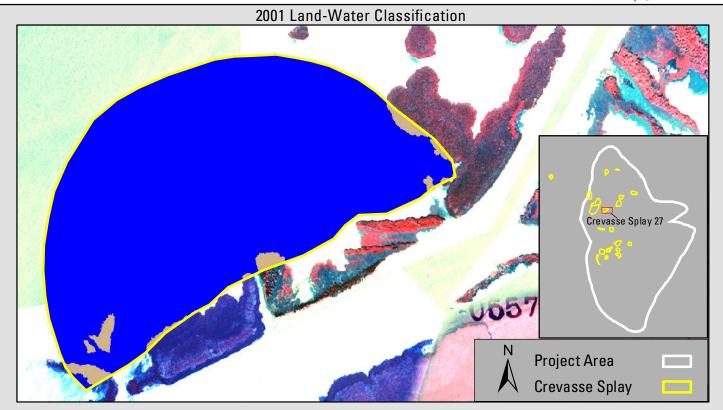
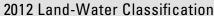


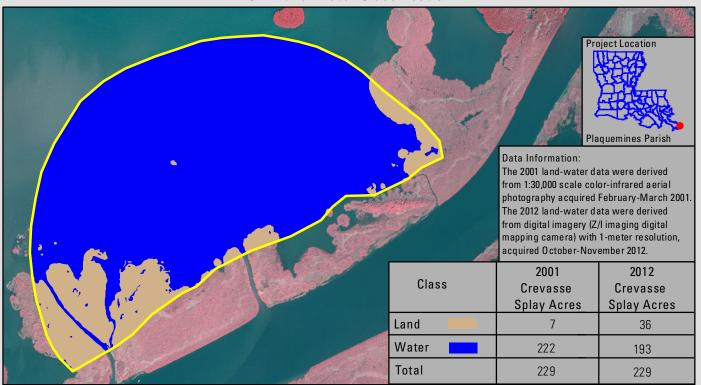
Delta Wide Crevasses (MR-09) Splay 27 Coastal Wetlands Planning, Protection and Restoration Act 2001 and 2012 Land-Water Classifications













New Orleans Regional Office

Scale= 1:13,000

0 0.25 0.5 Mile

0 0.25 0.5 Kilometer

Federal Sponsor: National Marine Fisheries Service

Map ID: USGS-NWRC 2013-02-0047