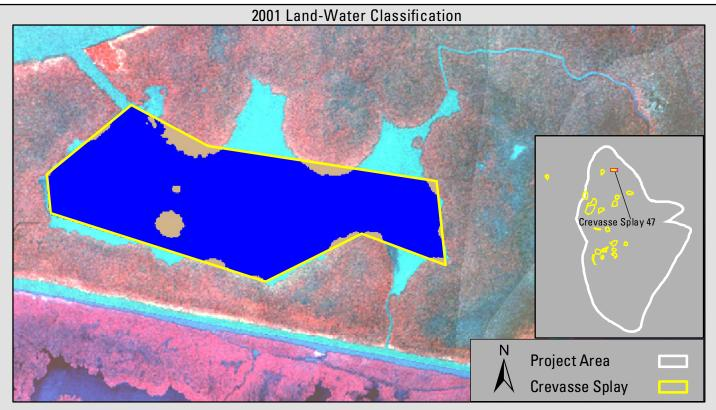
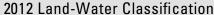


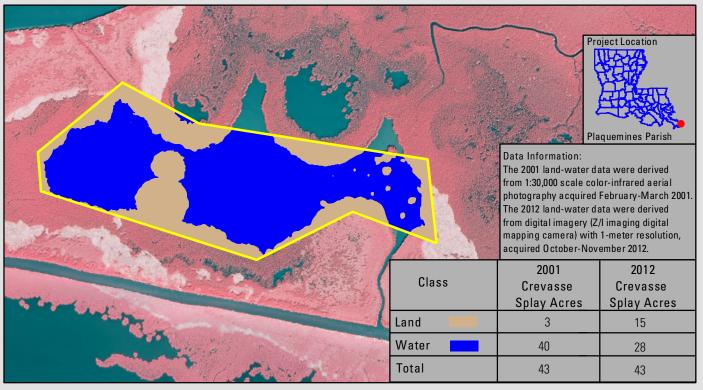
Delta Wide Crevasses (MR-09) Splay 47 Coastal Wetlands Planning, Protection and Restoration Act 2001 and 2012 Land-Water Classifications





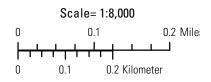






Prepared by:
U.S. Department of the Interior
U.S. Geological Survey
National Wetlands Research Center
Lafayette, Louisiana
and
Louisiana Coastal Protection and Resto

and
Louisiana Coastal Protection and Restoration Authority
New Orleans Regional Office



Federal Sponsor:
National Marine Fisheries Service



Map ID: USGS-NWRC 2013-02-0052