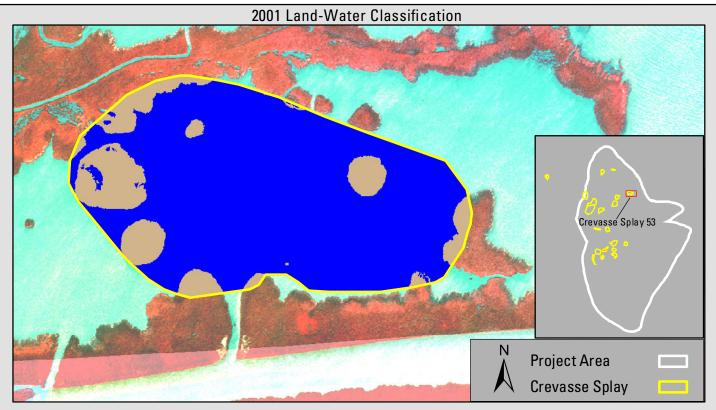
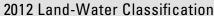


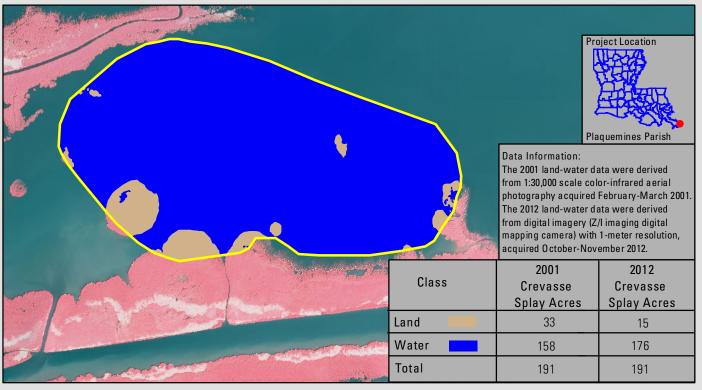
## Delta Wide Crevasses (MR-09) Splay 53 Coastal Wetlands Planning, Protection and Restoration Act 2001 and 2012 Land-Water Classifications











Prepared by:
U.S. Department of the Interior
U.S. Geological Survey
National Wetlands Research Center
Lafayette, Louisiana
and
Louisiana Coastal Protection and Restoration Authority
New Orleans Regional Office

Scale= 1:13,000

0 0.2 0.4 Mile

0 0.2 0.4 Kilometer

Federal Sponsor: National Marine Fisheries Service



Map ID: USGS-NWRC 2013-02-0054