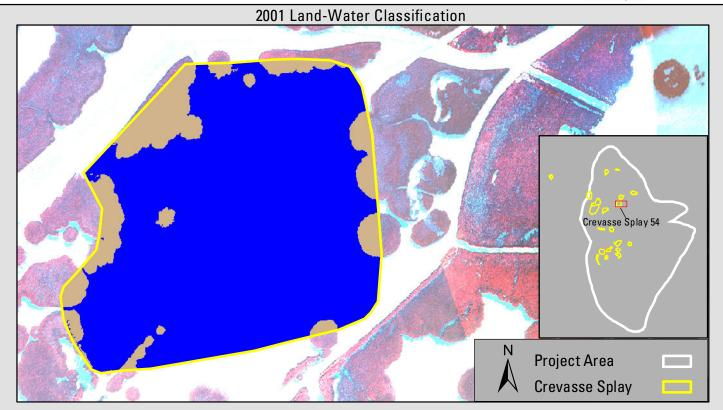
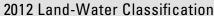


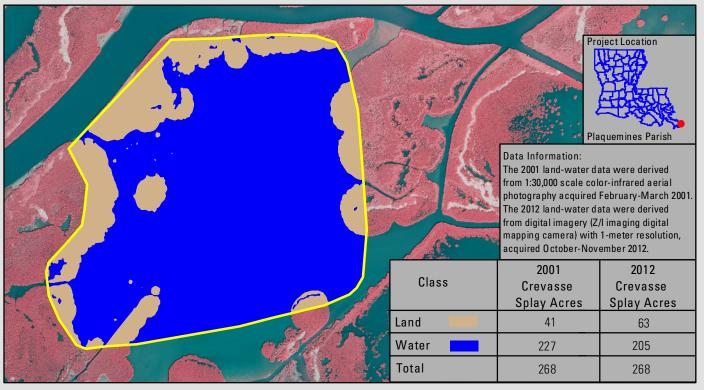
Delta Wide Crevasses (MR-09) Splay 54 Coastal Wetlands Planning, Protection and Restoration Act 2001 and 2012 Land-Water Classifications











Prepared by:
U.S. Department of the Interior
U.S. Geological Survey
National Wetlands Research Center
Lafayette, Louisiana
and
Louisiana Coastal Protection and Restoration Authority

New Orleans Regional Office

Federal Sponsor:
National Marine Fisheries Service



Map ID: USGS-NWRC 2013-02-0055