# **REGION 1**

# **Coastal Wetlands Planning Protection & Restoration Act**

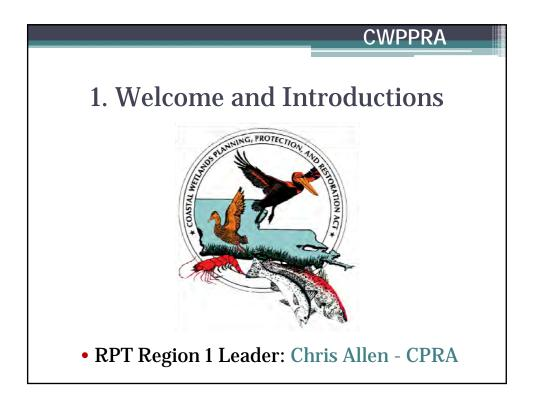
# 23<sup>rd</sup> Priority Project List

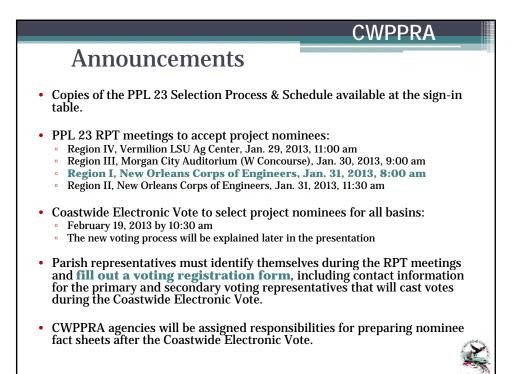


**Region 1** 

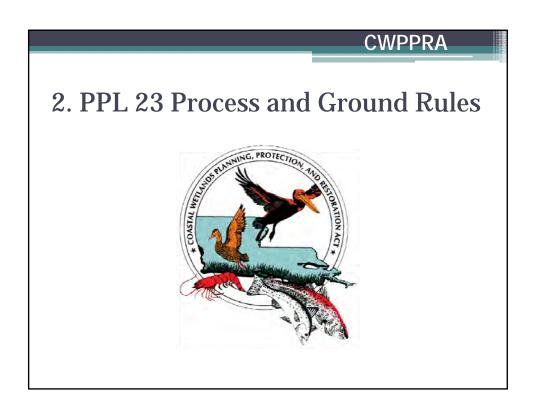
**Regional Planning** Team Meeting

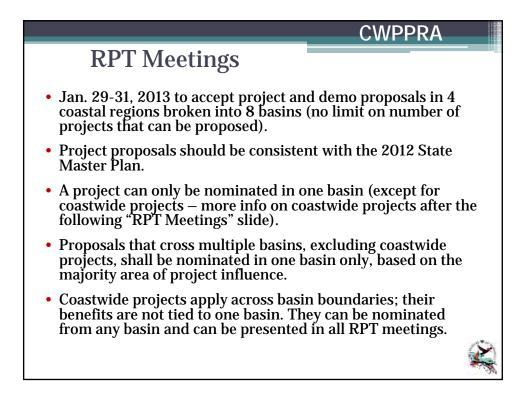
January 31, 2013 New Orleans, LA

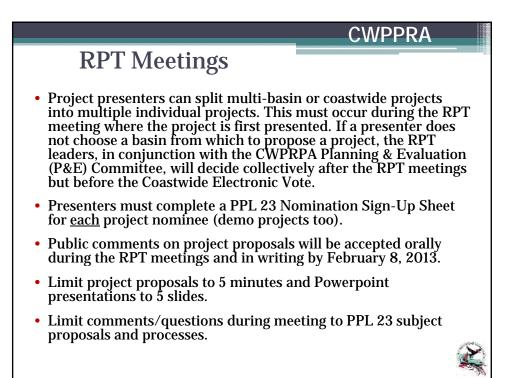


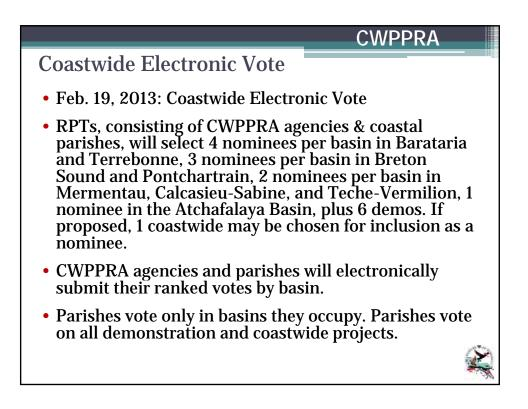


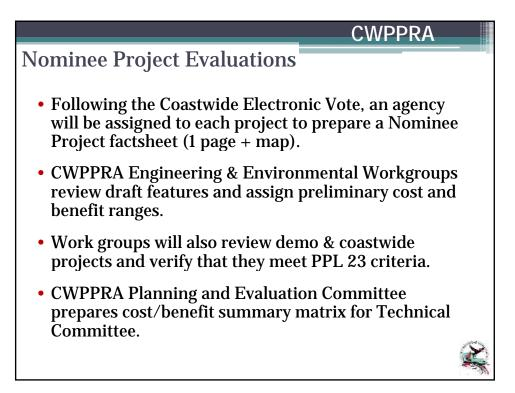
CWPPRA
Region 1 Parishes
<ul> <li>Eligible parishes for Pontchartrain Basin in Region 1 include:</li> </ul>
Plaquemines Parish
Jefferson Parish
Orleans Parish
St. Bernard Parish
• Ascension Parish
Livingston Parish
St. James Parish
St. Charles Parish
St. John the Baptist Parish
St. Tammany Parish
<ul> <li>Tangipahoa Parish</li> </ul>

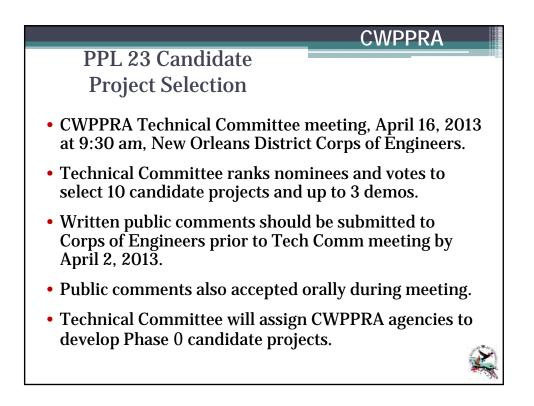


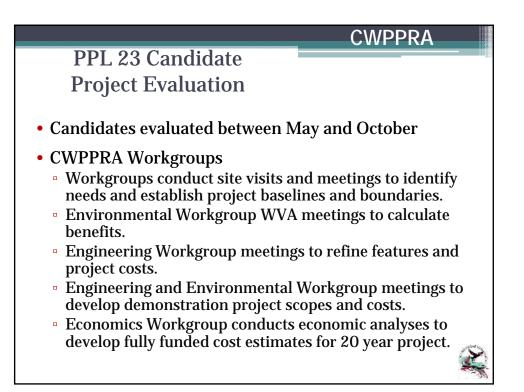


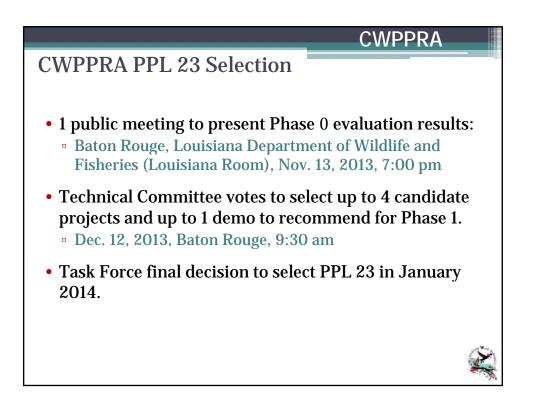


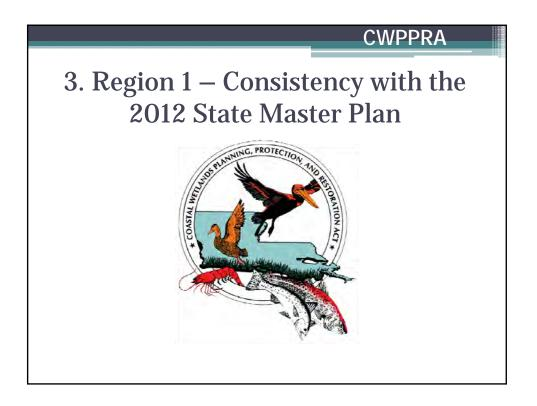


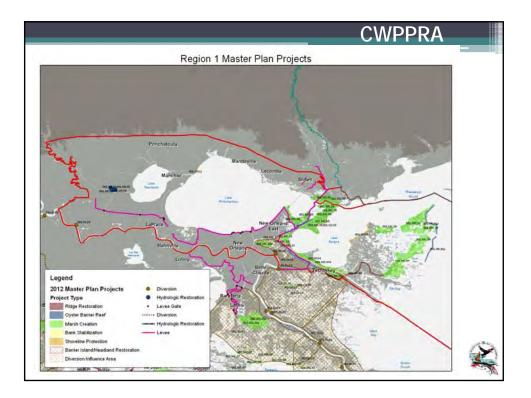








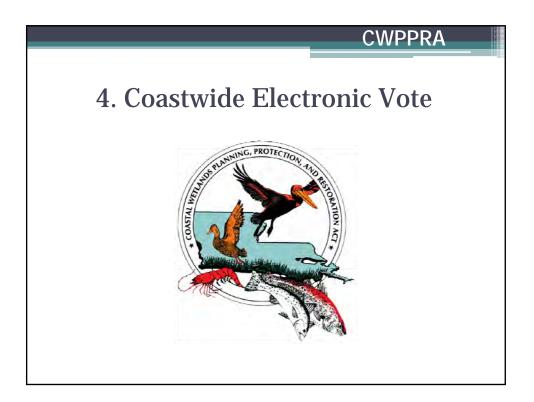




Project Type	Project Name	Project Costs	Project No.
Hydrologic Restoration	Amite River Diversion Canal: Hydrologic restoration in the western Maurepas Swamp by gapping spoil banks along the Amite River Diversion Canal to eliminate impoundment and restore hydrologic exchange.	\$4M	001.HR.01
Marsh Creation	Hopedale Marsh Creation: Creation of approximately 550 acres of marsh in northern Breton Sound in the vicinity of Hopedale to create new wetland habitat, restore degraded marsh, and reduce wave erosion.	\$147M	001.MC.02
Marsh Creation	New Orleans East Landbridge Restoration (1st Period Increment): Creation of approximately 8,510 acres of marsh in the New Orleans East Landbridge to create new wetland habitat, restore degraded marsh, and reduce wave erosion.	\$473M	001.MC.05
Marsh Creation	New Orleans East Landbridge Restoration (2nd Period Increment): Creation of approximately 8,510 acres of marsh in the New Orleans East Landbridge to create new wetland habitat, restore degraded marsh, and reduce wave erosion.	\$1,890M	001.MC.05
Marsh Creation	Lake Borgne Marsh Creation-Component A: Creation of approximately 2,230 acres of marsh along the south shoreline of Lake Borgne near Proctors Point to create new wetland habitat, restore degraded marsh, and reduce wave erosion.	\$620M	001.MC.07a
Marsh Creation		\$234M	001.MC.08a
Marsh Creation		\$3,046M	001.MC.09

		CV	VPPRA
Project Type	Project Name	Project Costs	Project No.
Marsh Creation	Golden Triangle Marsh Creation: Creation of approximately 2,440 acres of marsh in the Golden Triangle area to create new wetland habitat, restore degraded marsh, and reduce wave erosion.	\$293M	001.MC.13
Oyster Barrier Reef	Biloxi Marsh Oyster Reef: Creation of approximately 113,000 feet of oyster barrier reef along the eastern shore of Biloxi Marsh to provide oyster habitat, reduce wave erosion, and prevent further marsh degradation.	\$83M	001.OR.01a
Ridge Restoration	Bayou LaLoutre Ridge Restoration: Restoration of approximately 117,000 feet (270 acres) of historic ridge along Bayou LaLoutre to provide coastal upland habitat, restore natural hydrology, and provide wave and storm surge attenuation.	\$61M	001.RC.01
Sediment Diversion	Central Wetlands Diversion (5,000 cfs): Sediment diversion into Central Wetlands in the vicinity of Violet to provide sediment for emergent marsh creation and nutrients to sustain existing wetlands, 5,000 cfs capacity (modeled at 5,000 cfs when Mississippi River flow exceeds 200,000 cfs and no operation for river flows below 200,000 cfs).	\$189M	001.DI.18
Sediment Diversion	West Maurepas Diversion (5.000 cfs): Diversion(s) into western Maurepas Swamp in the vicinity of Convent/Blind River or Hope Canal to sustain existing bald cypress-tupelo swamp habitat, maximum capacity 5,000 cfs (modeled at 5,000 cfs when Mississippi River flow exceeds 600,000 and at 500 cfs for river flows between 200,000-600,000 cfs).	\$127M	001.DI.29
Shoreline Protection	East New Orleans Landbridge Shoreline Protection: Shoreline protection through rock breakwaters of approximately 27,000 feet of coastal marsh on the east side of the New Orleans Landbridge in the vicinity of Alligator Bend to preserve shoreline integrity and reduce wetland degradation from wave erosion.	\$44M	001.CO.03
Shoreline Protection	Manchac Landbridge Shoreline Protection: Protection of approximately 8,000 feet of Lake Pontchartrain shoreline north of Pass Manchac near Sinking Bayou through rock breakwaters to preserve shoreline integrity and reduce wetland degradation from wave erosion.	\$13M	001.SP.01

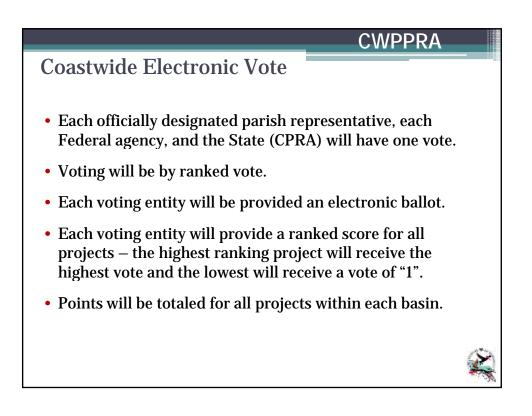
		CV	VPPRA
Project Type	Project Name	Project Costs	Project No.
Shoreline Protection	Eastern Lake Borgne Shoreline Protection: Shoreline protection through rock breakwaters of approximately 57,000 feet of the eastern shore of Lake Borgne from Mahleruerux Point to the vicinity of Point aux Marchettes to preserve shoreline integrity and reduce wetland degradation from wave erosion.	\$85M	001.SP.03
Shoreline Protection	MRGO Shoreline Protection: Shoreline protection through rock breakwaters of approximately 133,000 feet of the north bank of the Mississippi River Gulf Outlet from the Inner Harbor Navigation Canal to Bayou La Loutre to preserve shoreline integrity and reduce wetland degradation from wave erosion.		001.SP.04

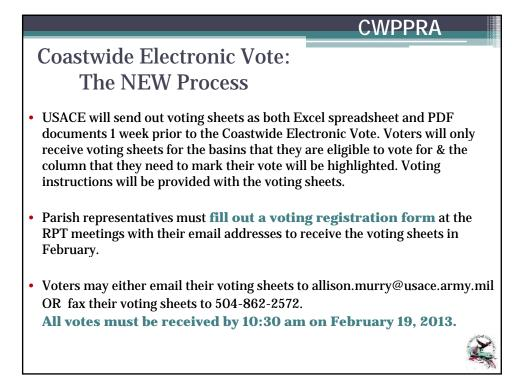


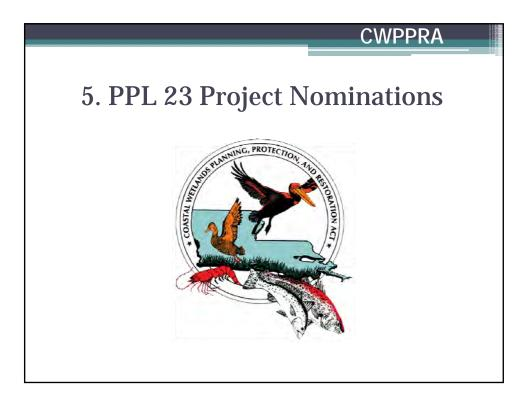
# CWPPRA

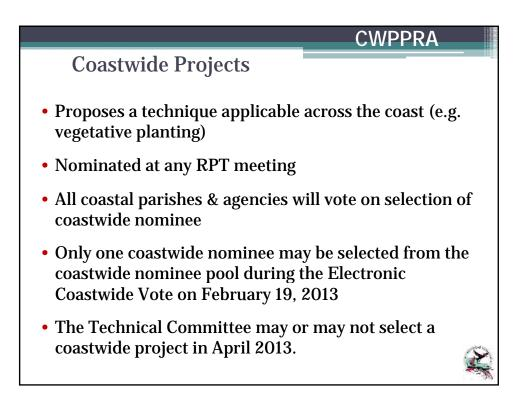
# Coastwide Electronic Vote

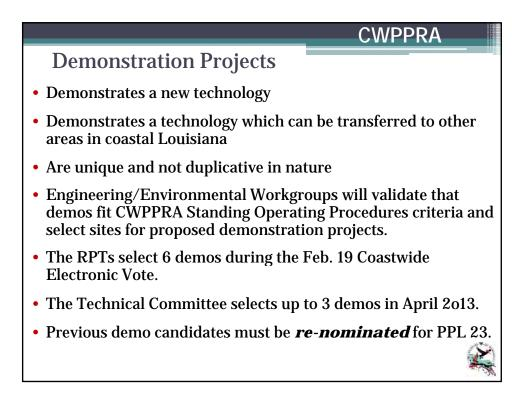
- **Feb. 19, 2013**: The Coastwide Electronic Vote to select 4 nominees per basin in Barataria and Terrebonne, 3 nominees per basin in Breton Sound and Pontchartrain, 2 nominees per basin in Mermentau, Calcasieu-Sabine, and Teche-Vermilion, and 1 nominee in the Atchafalaya Basin. 1 coastwide project and 6 demos may also be selected.
- Parishes of each basin are asked to *identify* <u>TODAY</u> *who will vote* during the Coastwide Electronic Vote.
- No additional projects can be nominated after the RPTs.
- No significant changes to projects proposed at the first round of RPT meetings will be allowed (this includes combining projects).
- Public comments will be heard today and written comments must be submitted by 2/8/2013.

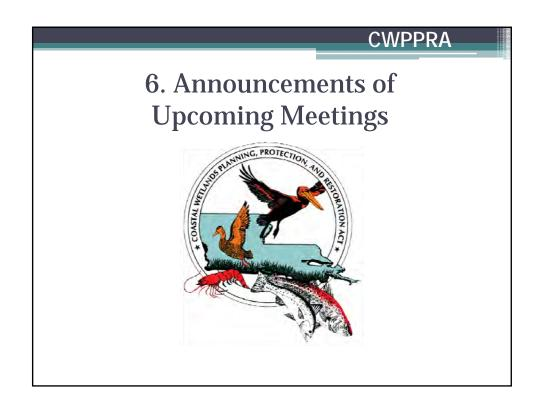












CWPPRA
PPL 23 Timeline
<ul> <li><u>Coastwide Electronic Vote, Feb. 19, 2013</u></li> <li>21 basin-project nominees, 1 coastwide nominee, and 6 demos selected</li> </ul>
<ul> <li><u>Technical Committee Mtg, Apr. 16, 2013, New</u></li> <li><u>Orleans</u></li> <li><u>Selection of 10 candidates and up to 3 demos</u></li> </ul>
<ul> <li>PPL Public Comment Mtg</li> <li>Nov. 13, 2013, Baton Rouge</li> </ul>
<ul> <li><u>Technical Committee Mtg, Dec. 12, 2013, New</u> <u>Orleans</u></li> <li><u>Recommend up to 4 projects for Phase 1 funding</u></li> </ul>
<u>Task Force Mtg. Jan. 2014, New Orleans</u> Final Selection of projects for Phase 1 funding

# CWPPRA Written Comments Send written comments on projects & demos proposed today to the CWPPRA program manager o Deadline: February 8, 2013 Brad Inman CWPPRA Program Manager U.S. Army Corps of Engineers P.O. Box 60267 New Orleans, Louisiana 70160 Erax: 504-862-2572 (Attn: Brad Inman)



s-,

· a



DATE	SPONSORING ORGANIZATION	LOCATION
January 31, 2013 8:00 A.M.	COASTAL WETLANDS PLANNING, PROTECTION AND RESTORATION ACT	U.S. Army Corps of Engineers District Assembly Room 7400 Leake Ave. New Orleans, LA
PURPOSE	EETING OF THE REGIONAL PLANNING TEAM REGION	I.
	PARTICIPANT REGISTER*	
NAME	JOB TITLE AND ORGANIZATION	PHONE NUMBER/EMAIL
Mallory Rochique	Civil Tengineer Jusern Fenstermaker	malloy@fensternater.com
Ken Teague	environmental scientisi EPA	214-665-6687 Hentrop
Jenni Schindler	Civil Engr Intern - Fenstermaker	jenni@fenstermaker.c
Karl Pedlhauc	Program Manager - RECON	Karl. peckhans@ reconservices.com
MONTY MARTIN	BUSINESS MANAGER - RECON	832-795-1652 monty.martin ercon
JASON KROIL	CIVIL ENGINEER USDA-NRCS	2253890347
Quin Kinher	NRES	725-382-2047
Jane Rowan	Normandeau	jrowan @ normandeau.com 610-635-9359
Jammie Faubrite	CPRA	jannie. fair Vellaugov 225-342:4119
NinReins	Engileer MWH	ning, peins @ muhglaba
John Catalanoto	Ensince Mult	john. Catalanotto Q 604) 468-6629
Andrew Woodroof	Engineer Digital Engineering	awordroof@deiinet
Chris Aller	CPRA	chrs_allen@la.gov
MIKE ROUGRO	C.F. BEAN LLC	mromero@cfbean.c
VIDA CARVER	CPRA	Vida. carver@la-gov
Alton Jower DR	USIDA - NPCS	J
Brin Maase	CPRA	225-392-1425
Joe Gonzales	Manson Construction Co	985-580-1900
PATRICK WILLIAMS	NOAA/NMES	225-389-050° ON 208
Ron Bowtan,	NIRCS	337 291-3067
RonHarper	City of New Orleans	225-3177926
My FORM 583-R	(VUBA/NMES	725-579-8341
JAN 88	* If you wish to be furnished a copy of the attendance record, please indicate so next to your name.	



49.

Чř

### ATTENDANCE RECORD



DATE	SPONSORING ORGANIZATION	LOCATION
January 31, 2013 8:00 A.M.	COASTAL WETLANDS PLANNING, PROTECTION AND RESTORATION ACT	U.S. Army Corps of Engineers District Assembly Room 7400 Leake Ave. New Orleans, LA
PURPOSE		_
MI	ETING OF THE REGIONAL PLANNING TEAM REGION	1
AL MANAE I	PARTICIPANT REGISTER*	
NAME NYAK PRINDA	JOB TITLE AND ORGANIZATION	PHONE NUMBER/EMAIL
Charles Sasser	LSU	225 578 6375
Robert Dubois	FWS	337-291-3127
Steve Beck	LDWF	
Kevin Kay	USFWS	337-291-3120
Inicia Keffer	GRN	724-331-1672
Christia Kiglen	USPWS 1	985-882-2000
Hr. Whech	Conocottill. As /LLE, LLE	337-540-8801
Jason Smich	Setteran Parish Environment Dept.	504731-4612
Augela Trahan	FWS	337-271 3137
Marnie Winter	Jeff. Parish	504-736-6443
Vicki Duphin	Jeff Parish / Show	304-832-4880
Charles Leon,	ST. BERNARD PARISH	504-460 3270
Sam Bently	Predessing LSM	225578573
Non A. Verdun	Jeff Parish (Crown Point)	501)688-7551
LMV FORM 583-R	* If you wish to be furnished a copy of the attendance record,	
JAN 88	please indicate so next to your name.	

# **Region 1 – PONTCHARTRAIN BASIN**

Project Number	Project Proposals
R1-PO-01	Shell Beach Marsh Creation and Nourishment
R1-PO-02	Oyster Bay Oyster Reef Restoration & Marsh Creation
R1-PO-03	New Orleans Landbridge Shoreline Stabilization & Marsh Creation
<del>R1-PO-04</del>	North Goose Point Marsh Restoration (not consistent with 2012 State Master Plan)
R1-PO-05	Fritchie Marsh Creation
R1-PO-06	Golden Triangle Marsh Creation
R1-PO-07	Shell Beach Marsh Creation

# R1-PO-01

# **Shell Beach Marsh Creation and Nourishment**

Consistent with 2012 State Master Plan

### PPL 23 PROJECT FACT SHEET January 31, 2013

### **Project Name:**

Shell Beach Marsh Creation Project

### **Master Plan Strategies:**

Regional Strategy: Restore and Sustain Marshes, Constrict breaches between MRGO and Lake Borgne with created marshes. Lies within Project 001.MC.07a

### **Project Location:**

The project is located in Region 1, in the Pontchartrain Basin. The project site is located between south shore of Lake Borgne and north bank of the MRGO channel in the vicinity of Yscloskey and Fort Beauregard in St. Bernard Parish, Louisiana.

### **Problem:**

Due to subsidence, wind driven wave erosion, and salt water intrusion, the project area consists of approximately 1,270 acres of broken marsh, including approximately 500 acres of shallow open water. Critical breaches in the shoreline wave action from Lake Borgne are impacting interior wetland habitat including shallow water ponds and vegetated marshes and are contributing to the interior marsh loss. Lost marsh areas and subsiding marsh need to be maintained. Stabilizing the landbridge with new emergent marsh would prevent coalescence of Lake Borgne with the Mississippi River Gulf Outlet and protect local communities and infrastructure.

### **Proposed Project Features:**

Marsh creation in five existing open water areas and marsh nourishment in the immediate proximity of the marsh creation sites. Material that is placed over existing marsh will not exceed 1'above the existing marsh elevation. The proposed marsh restoration through dedicated dredging from the southern lobe of Lake Borgne will also require the construction of sacrificial earthen retention dikes. The existing earthen ridge along the south shore of Lake Borgne will be used to the maximum extent possible for dredged material slurry retention. Approximately 2,300,000 cubic yards of borrow would be required to construct the five proposed sites. Borrow material would be obtained from NEPA cleared sites approximately 3500 feet off the Lake Borgne shoreline.

### Goals:

The project goal is to restore approximately 562 acres of vegetated wetlands to maintain the landbridge separating Lake Borgne from the MRGO.

### **Project Benefits:**


This project could result in the restoration of approximately 362 acres of shallow open water into newly created marsh, as well as provide nourishment of around 200 acres of adjacent wetlands, within the narrow land bridge in the vicinity of Yscloskey and Fort Beauregard.

### **Preliminary Construction Costs:**

The construction cost including 25% contingency is estimated to be around \$19,000,000.

### **Preparers of Fact Sheet:**

Scott Wandell, USACE, 504-862-1878, scott.f.wandell@usace.army.mil



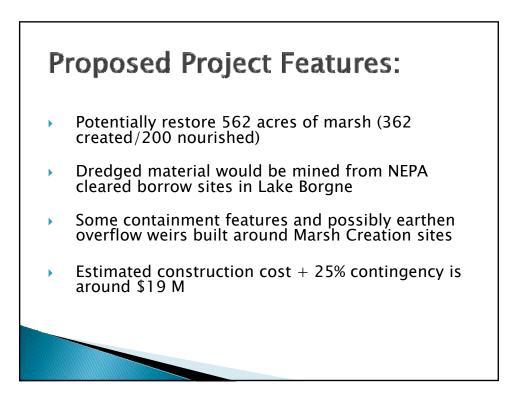
# <section-header><section-header><text>

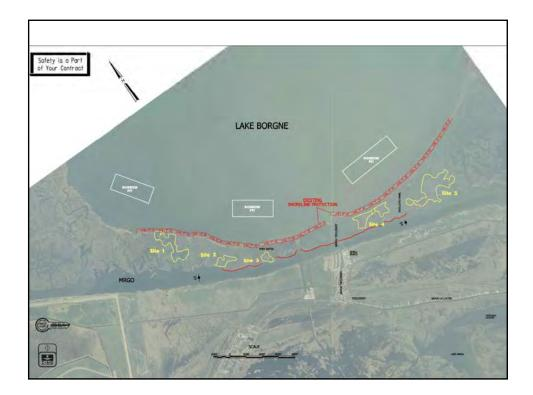


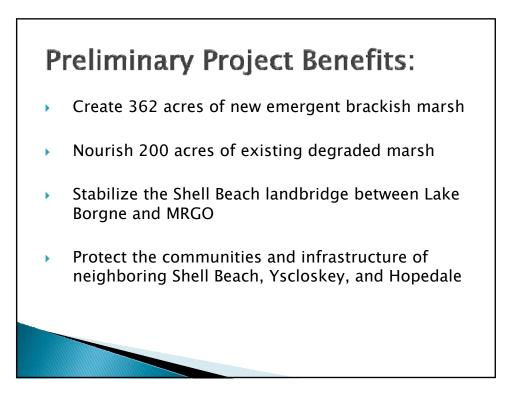














# R1-PO-02

# **Oyster Bay Oyster Reef Restoration & Marsh Creation**

Consistent with 2012 State Master Plan

R1-P0-02

## PPL22 PROJECT NOMINEE FACT SHEET January 31, 2013

### **Project Name:**

Oyster Bay Oyster Reef Restoration and Marsh Creation

### Louisiana's Comprehensive Master Plan for a Sustainable Coast

1<sup>st</sup> Implementation Period. Component of Biloxi Marsh Oyster Reef Project No. 001.OR.01a

### **Project Location:**

Region 1, Breton Basin, St. Bernard Parish, Oyster Bay

### **Problem:**

The shoreline along Chandeleur Sound is exposed to a high energy wave environment. The marsh in the area that is exposed to this high energy wave environment suffers from shoreline erosion. Without an active deltaic supply of sediment, this area suffers a net loss of land from erosion, subsidence and sea level rise

### Goals:

The goal of this project is to create an oyster reef network along the shoreline to prevent shoreline erosion and to create marsh in targeted open water areas behind the shoreline protection.

### **Proposed Solution:**

The project would place approximately 10 miles of oyster reef substrate and would create about 242 acres of emergent marsh with hydraulically pumped dredged material from a borrow area in Chandeleur Sound. Several areas will be filled in order to create marsh. The oyster reef substrate will extend above the water line in order to reduce wave energy.

### **Project Benefits:**


- The project will create 242 acres of emergent marsh habitat.
- Maintain shoreline between Drum Bay and Chino Bay
- Completes first half of Oyster Reef Restoration component of Louisiana's State Master Plan for a Sustainable Coast.

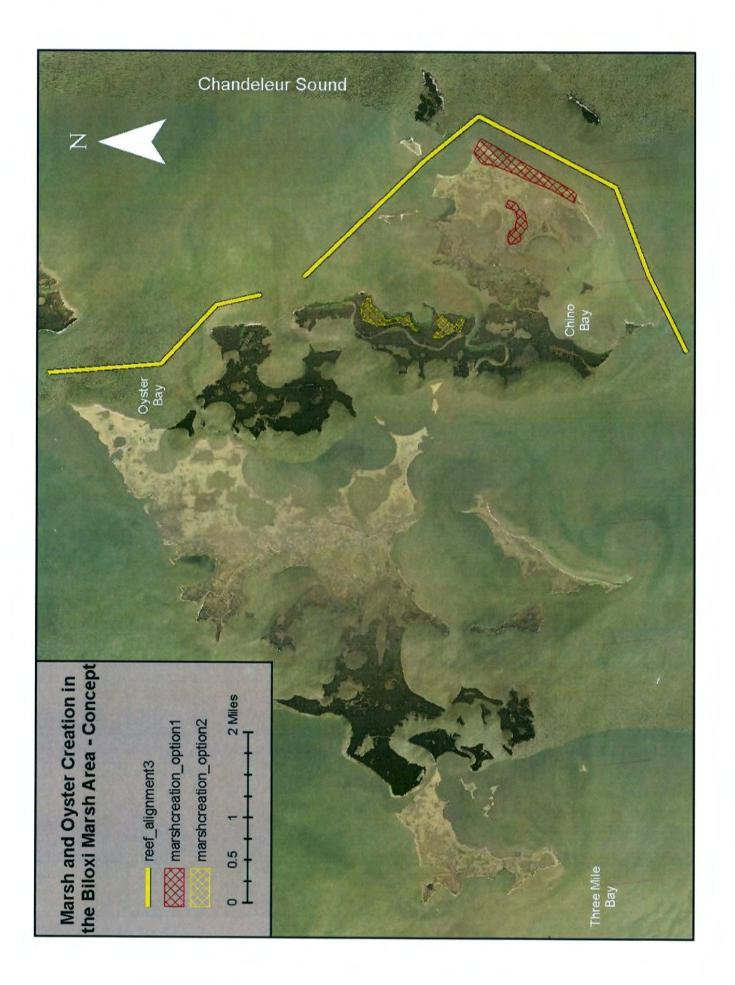
### **Project Costs:**

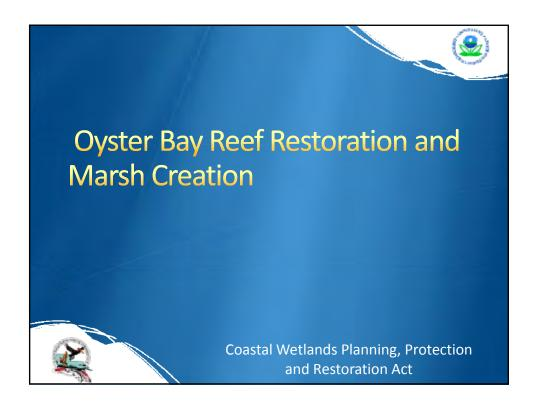
The preliminary project cost estimate with 25% contingency \$30 - \$35 million

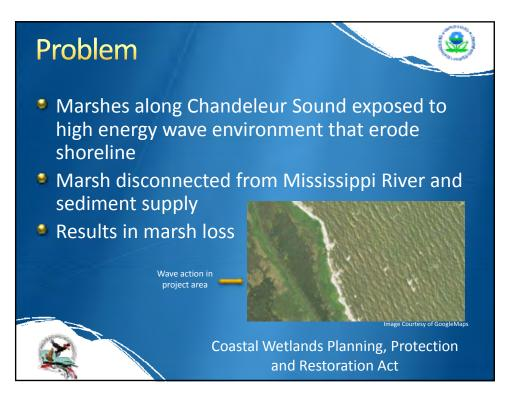
### **Preparer(s) of Fact Sheet:**

Chris Llewellyn, EPA, (214) 665-7239; llewellyn.chris@epa.gov
















# R1-PO-03

# New Orleans Landbridge Shoreline Stabilization & Marsh Creation

Consistent with 2012 State Master Plan

R1-PD-03

### PPL 23 PROJECT NOMINEE FACT SHEET January 31, 2013

### **Project Name**

New Orleans Landbridge Shoreline Stabilization & Marsh Creation Project (Hospital Wall Area)

### **Coast 2050 Strategies, Basin Strategies**

Maintain shoreline integrity of Lake Pontchartrain to protect regional ecosystem values.
 Maintain Eastern Orleans Land Bridge by marsh creation and shoreline protection.

### **Project Location**

Region 1, Pontchartrain Basin, Orleans Parish, along the east portion of Lake Pontchartrain on both sides of Hwy 90 between Hospital Road and Greens Ditch

### Problem

Since 1956, the project area has lost more than 110 acres of wetlands along the east shore of Lake Pontchartrain between Hospital Road and the Greens Ditch area. The shoreline in the Hospital Wall Area has retreated approximately 450 feet since 1956. Wetland losses were accelerated by winds and storm surge caused by Hurricanes Katrina and Rita. Within the project area, these storms alone converted approximately 70 acres of interior marsh to open water ponds. Flooding of nearby communities during strong northwest winds may be partially attributed to these high wetland losses. Stabilizing the shoreline and protecting the remaining marsh would protect natural coastal resources, communities and infrastructure.

The average shoreline retreat along the Lake Pontchartrain shoreline in the project area is approximately 5 ft./year (retreat was measured via Google Earth imagery from 1989 to 2009). Some areas have a shoreline retreat as great as 15 ft./year and have broken into the interior marsh. The continued loss of wetlands in the area has the potential to breach this land bridge into Lake St. Catherine if no action is taken to stabilize this shoreline.

### Goals

- 1. Stop shoreline erosion.
- 2. Create/restore/nourish/protect brackish marsh
- 3. Protect the New Orleans Landbridge

### **Proposed Project Features**

- 1. Install approximately 6,628 linear feet of rock along the northwestern shoreline of the New Orleans Landbridge to protect wetlands
- 2. Create/restore/nourish ~ 188 acres of wetlands using dedicated dredge material

### **Project Benefits**

The project would protect and restore 15 acres of marsh via shoreline protection and approximately 188 acres via marsh creation and nourishment providing a net benefit of 143 acres over the project life. One key feature of this project is the protection of Hwy 90 which is used by the local communities as a hurricane evacuation route. The project site is also located in a critical area that provides one of the last lines of defense against storm surge coming into the Lake Pontchartrain system. The project protects the New Orleans Landbridge and maintains a portion of the lake rims of Lake Pontchartrain and Lake St. Catherine, which are structural components of the coastal ecosystem.

### **Identification of Potential Issues**

Rock shoreline protection projects historically require O&M. The project is located within Gulf sturgeon Critical Habitat.

## **Preliminary Construction Costs**

The estimated construction cost including 25% contingency is approximately \$14.6 M.

### **Preparers of Fact Sheet**

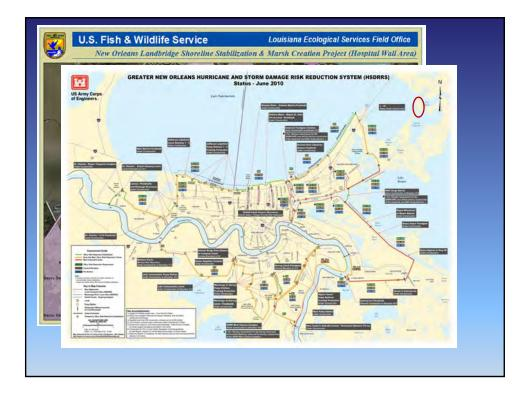
Angela Trahan, FWS, 337-291-3137, <u>angela\_trahan@fws.gov</u> Susan M. Hennington, USACE, 504-862-2504, <u>Susan.M.Hennington@usace.army.mil</u> Nathan S. Dayan, USACE, 504-862-2530, <u>Nathan.S.Dayan@usace.army.mil</u>

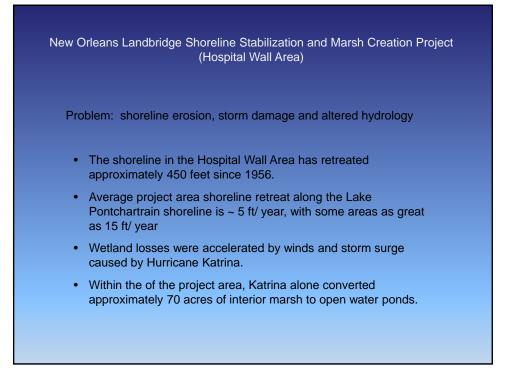


New Orleans Landbridge Shoreline Stabilization and Marsh Creation Project (Hospital Wall Area)

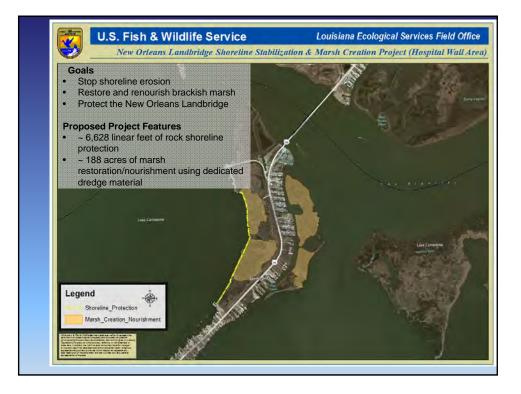



PPL 23 Region 1, Pontchartrain Basin














# <del>R1-PO-04</del>

# **North Goose Point Marsh Restoration**

NOT consistent with 2012 State Master Plan

R1-P0-04

### PPL23 PROJECT NOMINEE FACTSHEET January 31, 2013

Project Name: North Goose Point Marsh Restoration Project

### Coast 2050 Strategy, Region 1

- Coastwide Dedicated Dredging to Create, Restore, or Protect Wetlands; Maintenance of Gulf, Bay and Lake Shoreline.
- Regional Dedicated Delivery of Sediment for Marsh Building; (#10) Maintain Shoreline Integrity of Lake Pontchartrain to Protect Regional Ecosystem Values.
- Mapping Unit Maintain Shoreline Integrity.

### **Project Location**

Region 1, St. Tammany Parish, Lake Pontchartrain Basin, along the north shore of Lake Pontchartrain, within Big Branch Marsh National Wildlife Refuge and Fountainebleau State Park.

### Problem

Interior ponding and, to a lesser extent shoreline erosion, are the major causes of wetland loss in the project area. From 1974 to 1990 marsh loss rates averaged approximately 35 acres/year. Those high loss rates are associated with hydrologic alterations which allowed saltwater to penetrate the fresher marshes. In addition, the passage of Hurricane Katrina also contributed to the loss of as much as 3.6 square miles of wetlands within the project area. During the transition to a more brackish plant community coupled with the storm events of 2005, large ponds have formed. Although the shoreline erosion rates are relatively low, the shoreline is already breached in several areas, and marsh loss in the interior ponds is expected to increase as shoreline breaching continues. Shoreline breaching likely has been exacerbated due to the recent passage of Hurricane Isaac.

### **Proposed Project Features**

Sediment would be hydraulically dredged from Lake Pontchartrain and placed in designated areas within the ponds to create approximately 450 acres of emergent marsh and nourish approximately 300 acres of marsh. In all the ponds, marsh would be created to widen the shoreline so that the ponds would not be breached during the course of normal shoreline retreat. Sediment would be pumped within open water areas and allowed to over flow existing marsh. Containment dikes would be constructed to ensure marsh elevations are achieved. Initial elevations would depend on conditions of the dredged material, but material would be pumped to approximately 2.5 ft above marsh level to achieve final target elevation of +0.5 ft above marsh elevation.

### Goals

The primary goal is to re-create marsh habitat in the open water areas immediately behind the shoreline within Big Branch Marsh NWR. This will maintain the lake-rim function along this section of the north shore of Lake Pontchartrain.

### **Identification of Potential Issues**

The borrow areas in Lake Pontchartrain are located within Gulf sturgeon critical habitat.

### **Preliminary Construction Costs**

Preliminary construction costs are estimated around \$16 million which based on construction costs of the Goose Point/Point Platte Marsh Creation project (PO-33).

### **Preparer of Fact Sheet**

Angela Trahan, USFWS, (337) 291-3137, Angela Trahan@fws.gov




# North Goose Point Marsh Restoration Project



PPL 23 Region 1, Pontchartrain Basin







# R1-PO-05

# **Fritchie Marsh Creation**

Consistent with 2012 State Master Plan

### PPL23 PROJECT NOMINEE FACT SHEET February 7, 2013

## **Project Name**

Fritchie Marsh Creation

### **Project Location:**

Region 1, Pontchartrain Basin, St. Tammany Parish, located approximately three miles southeast of Slidell, Louisiana. A portion of the project is located on Big Branch National Wildlife Refuge.

## **Problem:**

A significant portion of the Fritchie Marsh was lost due to Hurricane Katrina. Post storm shallow open water areas dominate the landscape which reduces the effectiveness of the PO-06 CWPRRA project. Wetlands in the project vicinity are being lost at the rate -0.92%/yr based on the extended boundary during 1984 to 2011. These marshes cannot recover without replacement of lost sediment, which is critical if the northshore marshes are to be sustained. Marshes near the intersection of Highways 433 and 90 are semi-impounded with substantially limited tidal exchange.

## **Goals:**

Project goals include restoring and nourishing marsh, maintaining the structural integrity of Salt Bayou, and improving tidal exchange to created and existing marshes south of Prevost Island. Specific goals of the project are: 1) create 473 acres of marsh including 15,000 feet of tidal creeks and 50 acres of ponds and 2) nourish 25 acres of existing marsh.

### **Proposed Solution:**

Approximately 3.9 million cubic yards of material would be placed into three marsh creation areas to restore 473 acres and nourish approximately 25 acres of brackish marsh. Material would be dredged from a borrow site in Lake Pontchartrain. The borrow site would be designed to avoid and minimize impacts to sensitive aquatic habitat and existing shorelines. Tidal creeks and ponds (50 acres distributed between areas) would be constructed and retention levees would be gapped to support estuarine fisheries access to achieve functional marsh. Culverts would be installed to improve tidal exchange to marsh located south of Prevost Island

Note: Opportunities would be considered to expand the marsh creation area more on refuge property located on the north side of Salt Bayou in lieu of and/or the 100 ac polygon depicted south of Salt Bayou based on water depths determined during the candidacy stage. Also, sizing and siting of ponds is conceptually depicted and would be refined during candidacy stage. Conceptual layout of tidal creeks would be developed at that time.

## **Preliminary Project Benefits**

- 1) What is the total acreage benefited both directly and indirectly? The total project area is 498 acres.
- 2) *How many acres of wetlands will be protected/created over the project life?* Approximately 454 acres of brackish marsh will be protected/created over the project life.

- 3) What is the anticipated loss rate reduction throughout the area of direct benefits over the project?
   The anticipated land loss rate reduction throughout the area of direct benefits will be 50% over the projects life.
- Do any project features maintain or restore structural components of the coastal ecosystem such as barrier islands, natural or artificial levee ridges, beach and lake rims, cheniers, etc?
   The project will help maintain the natural ridge along and extending from Prevost Island.
- 5) What is the net impact of the project on critical and non-critical infrastructure? The project will have a net positive effect on the highways and adjacent development.
- To what extent does the project provide a synergistic effect with other approved and/or constructed restoration projects?
   The project will have a direct synergy with the PO-06 CWPPRA project.

## **Identification of Potential Issues**

Cooperation from the landowners is anticipated.

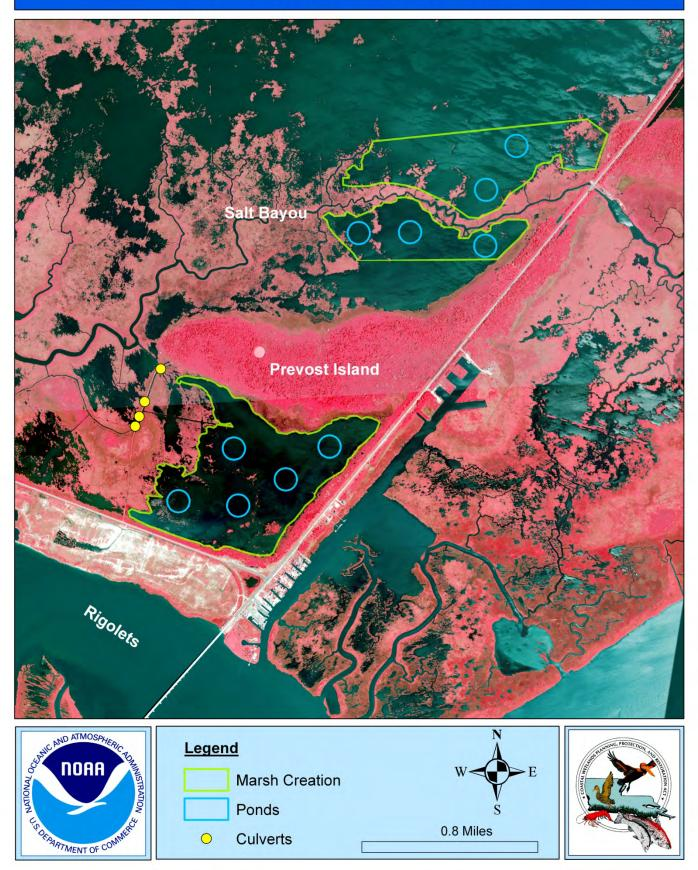
## **Preliminary Construction Costs**

The estimated construction cost including 25% contingency is \$30.2 million with a fully funded cost estimated in the \$35 - \$40M range.

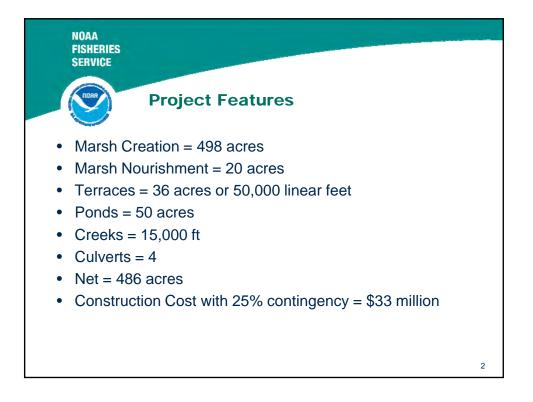
### **Preparer(s) of Fact Sheet:**


Patrick Williams, NOAA's National Marine Fisheries Service, 225-389-0508, ext 208; patrick.williams@noaa.gov

# **PPL 23: Fritchie Marsh Creation**









# R1-PO-06

# **Golden Triangle Marsh Creation**

Consistent with 2012 State Master Plan

# R1-P0-06

### PPL23 PROJECT NOMINEE FACT SHEET January 31, 2013

### **Project Name**

Golden Triangle Marsh Creation

### **Project Location**

Region 1, Lake Pontchartrain Basin, St. Bernard and Orleans Parishes

### Problem

Based on the USGS 1985 to 2009 loss rate, the wetlands in the South Lake Borgne subunit in which the Golden Triangle is located are being lost at -0.49%/year. Evaluation of 1998 to 2008 photography indicates interior breakup and coalescence of newly formed open water with historic ponds as well as increased connection with Bayou Bienvenue and the Gulf Intracoastal Waterway.

### **Proposed Solution**

The proposed project technique is marsh creation via dedicated dredging from Lake Borgne. The primary target fill area are those identified in red (186 of the 204 acres) that are very shallow as result of two disposal events by the Corps of Engineers for the construction of the surge barrier component of the Hurricane Surge Damage Risk Reduction System. Additional areas for marsh creation were selected based on water depth data and a strategy to restore areas closest to the surge barrier and the lake edge. The borrow site in Lake Borgne would be located far enough away from the existing marsh shoreline to prevent slope failure and inducing wave refraction/diffraction erosion and avoid sandy substrate preferred by the threatened Gulf sturgeon. Furthermore, the borrow site would not be dredged deeper than 15 feet below Mean Water Level to minimize potential impacts on dissolved oxygen and would be monitored to verify the rate of infilling and for water quality.

The conceptual project has been coordinated with staff of the Corps' Hurricane Protection Office. At the suggestion of their environmental staff, some acreage (e.g., 18 acres) would be excluded from P2 immediately adjacent to the GIWW, thus allowing for potential future disposal of material dredged to conduct maintenance on the surge barrier and avoidance of remaining deep water in that disposal area.

### Goals

The project goal is to create approximately 440 ac of brackish marsh using sediment dredging from Lake Borgne in a manner to compliment and not conflict with the Corps' surge barrier.

### **Preliminary Project Benefits**

- 1) What is the total acreage benefited both directly and indirectly? This total project area is 440 ac.
- 2) How many acres of wetlands will be protected/created over the project life? Approximately 389 ac of brackish marsh will be protected/created over the project life.
- *3)* What is the anticipated loss rate reduction throughout the area of direct benefits over the project life (<25%, 25-49%, 50-74%, and >75%)?

The anticipated land loss rate reduction throughout the area of direct benefits will be 50-74% over the projects life.

- Do any project features maintain or restore structural components of the coastal ecosystem such as barrier islands, natural or artificial levee ridges, beach and lake rims, cheniers, etc?
   No. However, the project will help maintain the continuity of the southwestern shoreline of Bayou Bienvenue.
- 5) What is the net impact of the project on critical and non-critical infrastructure? Although the marsh creation is located to maximize the synergy with the surge barrier, low elevations of marsh have been demonstrated to have a relative small positive effect on storm surge. Therefore, the project will have a minor net positive effect on a component of a critical flood protection system.
- To what extent does the project provide a synergistic effect with other approved and/or constructed restoration projects?
   The project will have a synergistic effect with the tentatively selected plan of the Mississippi River Gulf Outlet Ecosystem Restoration Study if funded for construction.

### **Identification of Potential Issues**


The proposed project may have potential land rights issues yet to be determined.


### **Preliminary Construction Costs**

The estimated construction cost including 25% contingency is estimated to be approximately \$22.1 million with a fully funded cost in the range of \$20-\$25 million.


### **Preparer(s) of Fact Sheet:**

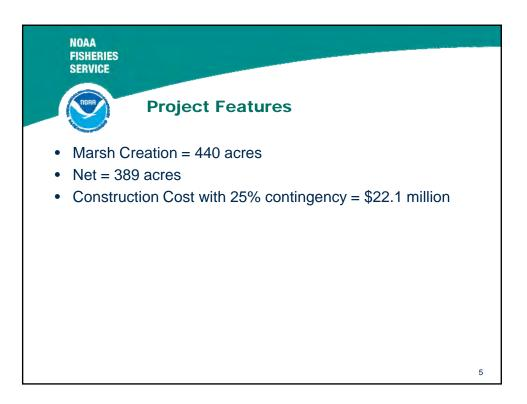
Patrick Williams, NOAA's National Marine Fisheries Service, 225-389-0508, ext 208; patrick.williams@noaa.gov

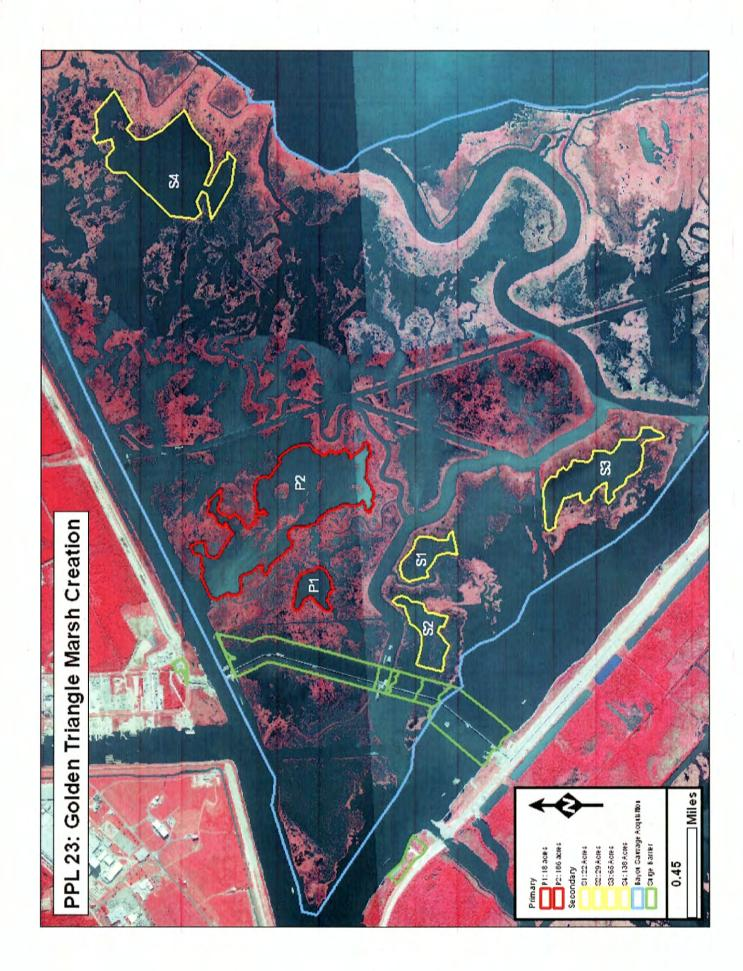












# R1-PO-07

# **Shell Beach Marsh Creation**

Consistent with 2012 State Master Plan

### PPL23 PROJECT NOMINEE FACT SHEET January 31, 2013

Project Name Shell Beach Marsh Creation

Louisiana's 2012 Coastal Master Plan Marsh Creation – 001.MC.07a

### **Project Location**

Region 1, Pontchartrain Basin, South Lake Borgne Mapping Unit, St. Bernard Parish, north bank of the MRGO in the vicinity of Shell Beach

### Problem

The marsh boundary separating Lake Borgne and the MRGO has undergone both interior and shoreline wetland losses due to subsidence, impacts related to construction and use of the MRGO (i.e., deep draft vessel traffic), and wind driven waves. Although much of the project area is protected from edge erosion by shoreline protection measures, interior wetland loss due to subsidence continues to cause marsh fragmentation and pond enlargement. Wetland loss rates in the applicable mapping unit are estimated to be -0.49%/year.

#### **Proposed Solution**

The proposed project's primary feature is to create and nourish 494 acres of marsh by dredging about 4.7 Mcy of sediment from Lake Borgne. Existing high shoreline along Lake Borgne and remnants of previous containment dikes would be used for containment to the extent practical. Constructed containment dikes would be breached/gapped as needed to provide tidal exchange after fill materials settle and consolidate. A closure structure (probably earthen) would be evaluated at the twin pipeline crossing in the northern cell. The project would nourish approximately 243 acres of existing fragmented marsh and create an additional 251 acres of marsh in existing open water areas. A target fill elevation of +2.5 feet is envisioned to enhance longevity of this critical land form.

#### Goals

The project would create and nourish about 494 acres of emergent brackish marsh.

### **Preliminary Project Benefits**

- 1) What is the total acreage benefited both directly and indirectly? The total project area is approximately 494 acres.
- 2) How many acres of wetlands will be protected/created over the project life? Assuming a 50% reduction in the background loss rate of -0.49%/year, the marsh creation and nourishment would result in 249 net acres after 20 years.
- What is the anticipated loss rate reduction throughout the area of direct benefits over the project life (<25%, 25-49%, 50-74%, and >75%)?
   A 50% loss rate reduction is assumed for both marsh creation and nourishment.

4) Do any project features maintain or restore structural components of the coastal ecosystem such as barrier islands, natural or artificial levee ridges, beach and lake rims, cheniers, etc?

The project would maintain the narrow landform between the shallow waters of Lake Borgne and the deeper MRGO as well as provide benefits to the Lake Borgne shoreline.

- 5) What is the net impact of the project on critical and non-critical infrastructure? The proposed project would provide benefits to the community of Shell Beach which will be increasingly exposed loss of the landform continues through subsidence and interior marsh loss. The project would also provide positive impacts to non-critical (i.e., minor oil and gas facilities) infrastructure. Targa has a major facility located in Shell Beach that receives, processes and distributes natural gas.
- To what extent does the project provide a synergistic effect with other approved and/or constructed restoration projects?
   The project would be synergistic with shoreline protection projects implemented under the CWPPRA program as well as other authorities.

### **Identification of Potential Issues**

The proposed project has one potential pipeline issue.

#### **Preliminary Construction Costs**

The estimated construction cost (including 25% contingency) is approximately \$27.2 M. The fully funded cost estimate is \$35.1 M.

#### **Preparer(s) of Fact Sheet:**

Rachel Sweeney, NOAA Fisheries, 225.389.0508 (ext 206), rachel.sweeney@noaa.gov





