


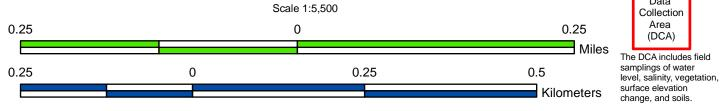
CRMS Site 395 Coastwide Reference Monitoring System (CRMS) 2005 Digital Image and Land-Water Analysis

2005 Digital Image



Prepared by: U.S. Department of the Interior U.S. Geological Survey National Wetlands Research Center Lafayette, Louisiana Prepared for: Thibodaux Field Office

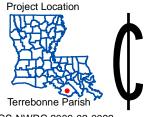
Data Source: The land-water data were obtained from digital imagery (Z/I Imaging digital mapping camera) with 1-meter resolution, acquired October-November 2005. All areas characterized by emergent vegetation, Louisiana Department of Natural Resources Coastal Restoration Division upland, wetland forest, or scrub-shrub were classified as land, while open water, aquatic classified as land, while open water, aquatic beds, and mudflats were classified as water.







2000 Lana Mator Moreago Robano	
Study Area	
77	
171	
248	



Map ID: USGS-NWRC 2006-02-0092