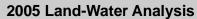
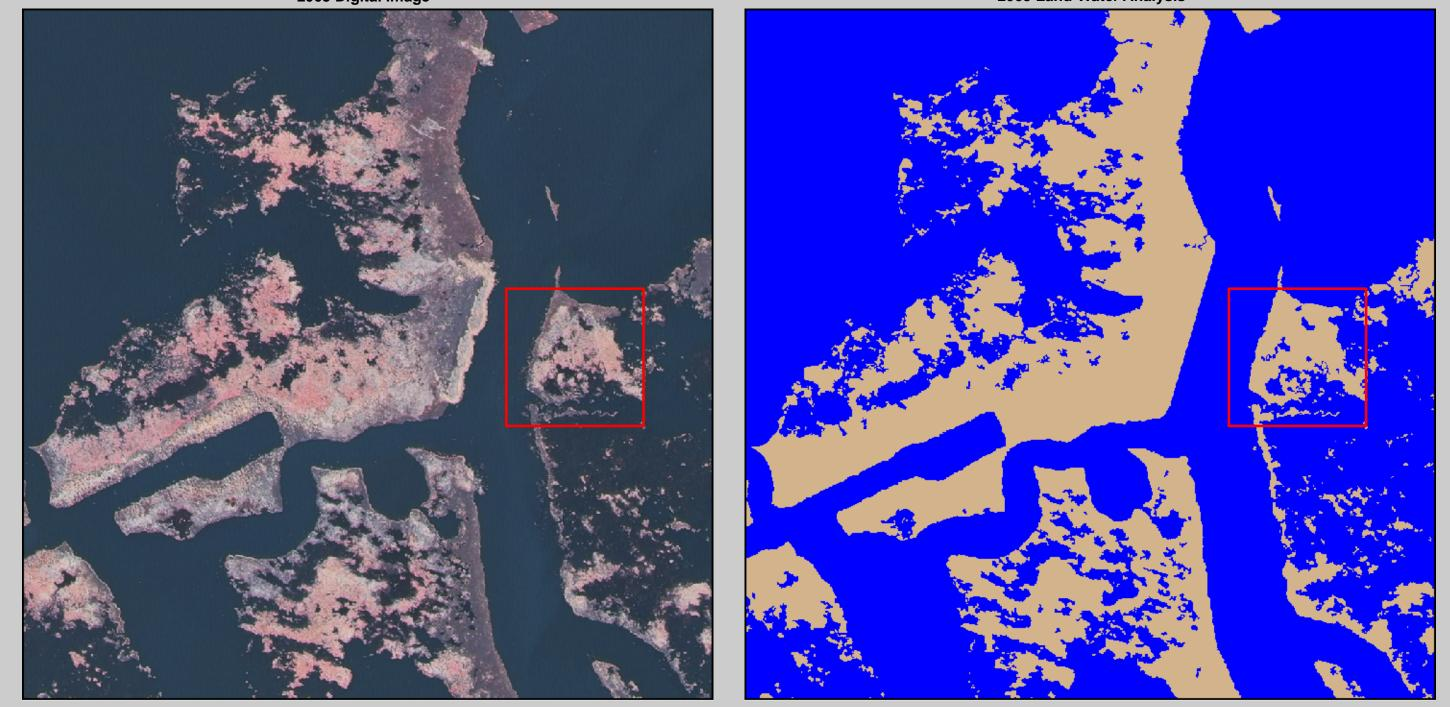


CRMS Site 121 Coastwide Reference Monitoring System (CRMS) 2005 Digital Image and Land-Water Analysis

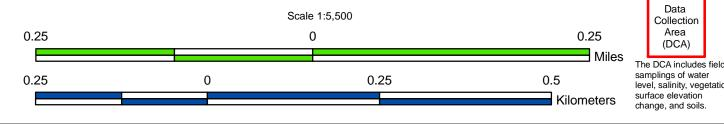
2005 Digital Image





Prepared by: U.S. Department of the Interior U.S. Geological Survey National Wetlands Research Center Lafayette, Louisiana

Data Source: The land-water data were derived from digital imagery (Z/I Imaging digital mapping camera) with 1-meter resolution, acquired October-November 2005. All areas Couper-November 2005. All areasCouper-November 2005.







2005 Land-Wate	er Acreage Results	Project Locatio
Class	Study Area	LANA .
Land	75	THE
Water	173	FRA
Total	248	Plaquemines Pa

Map ID: USGS-NWRC 2007-02-0243