


CRMS Site 153 Coastwide Reference Monitoring System (CRMS) 2005 Digital Image and Land-Water Analysis

2005 Digital Image





Prepared by: U.S. Department of the Interior U.S. Geological Survey National Wetlands Research Center Lafayette, Louisiana Prepared for: New Orleans Field Office

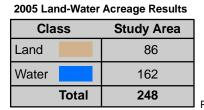
Data Source: The land-water data were derived from digital imagery (Z/I Imaging digital mapping camera) with 1-meter resolution, acquired October-November 2005. All areas characterized by emergent vegetation, Louisiana Department of Natural Resources Coastal Restoration Division upland, wetland forest, or scrub-shrub were classified as land, while open water, aquatic classified as land, while open water, aquatic beds, and mudflats were classified as water.

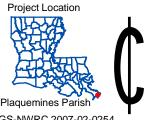






2005 Land-Water Analysis





Map ID: USGS-NWRC 2007-02-0254