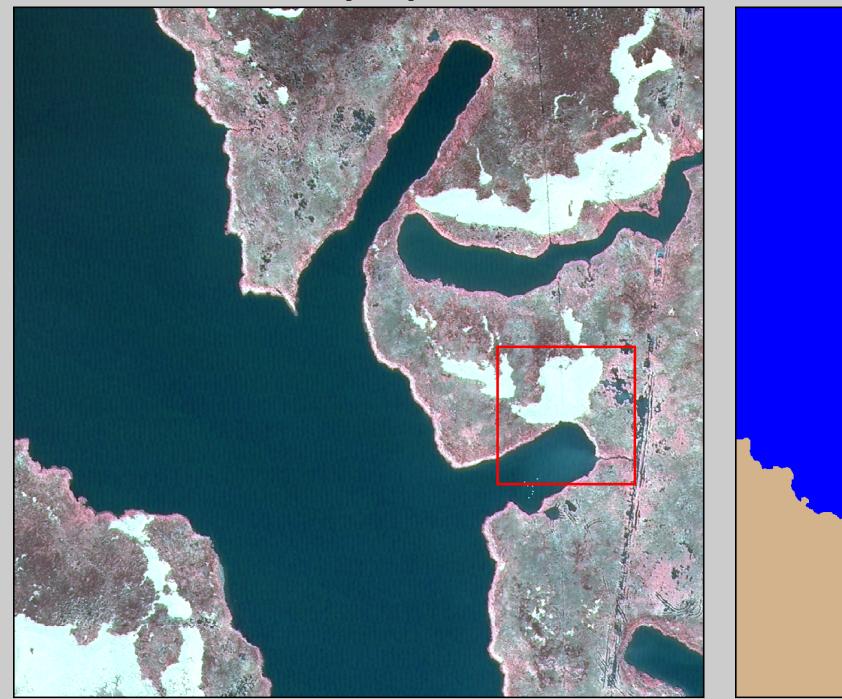


CRMS Site 3617

Coastwide Reference Monitoring System (CRMS) 2005 Digital Image and Land-Water Analysis

2005 Digital Image



2005 Land-Water Analysis

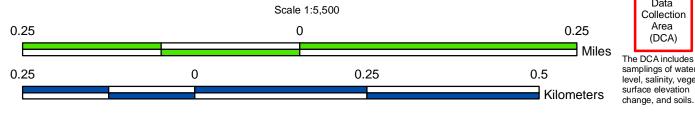
٠.

Data Collection Area (DCA)

The DCA includes field samplings of water level, salinity, vegetation, surface elevation

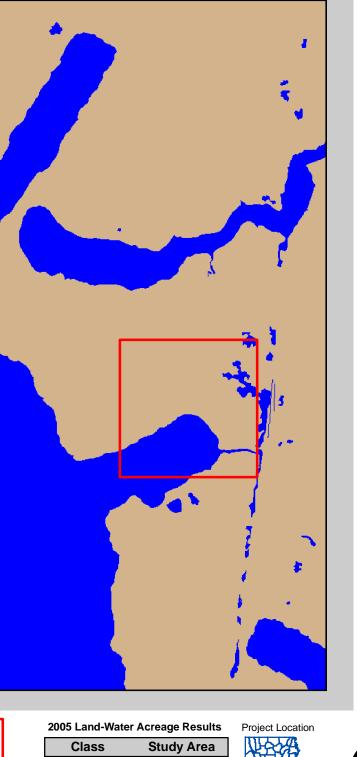
Prepared by: U.S. Department of the Interior U.S. Geological Survey National Wetlands Research Center Lafayette, Louisiana Prepared for: New Orleans Field Office

Data Source: The land-water data were derived from digital imagery (Z/I Imaging digital mapping camera) with 1-meter resolution, acquired October-November 2005. All areas characterized by emergent vegetation, Louisiana Department of Natural Resources Coastal Restoration Division upland, wetland forest, or scrub-shrub were classified as land, while open water, aquatic classified as land, while open water, aquatic beds, and mudflats were classified as water.

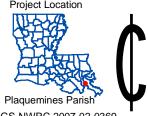








	-
Class	Study Area
Land	129
Water	119
Total	248



Map ID: USGS-NWRC 2007-02-0369