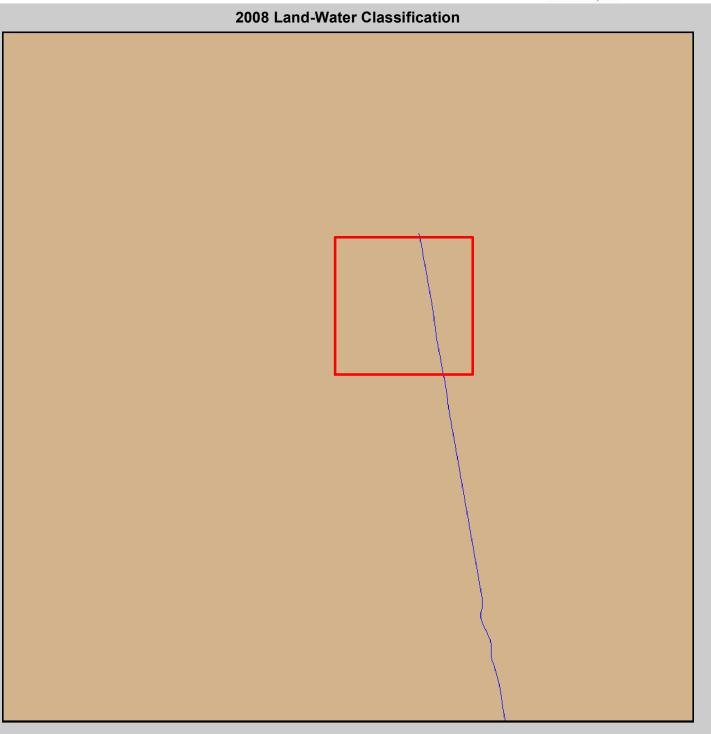


CRMS Site 65
Coastwide Reference Monitoring System (CRMS)
2008 Digital Image and Land-Water Classification





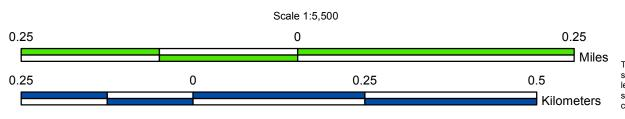




Prepared by: U.S. Department of the Interior
U.S. Geological Survey
National Wetlands Research Center Lafayette, Louisiana Prepared for: Louisiana Coastal Protection and Restoration Authority


New Orleans Field Office

Data Source: The land-water data were obtained from digital imagery (Z/I Imaging digital mapping camera) with 1-meter resolution, acquired October-November 2008. All areas characterized by emergent vegetation, upland, wetland forest, or scrub-shrub were classified as land, while open water, aquatic beds, and mudflats were classified as water.

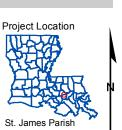


Data Collection Area (DCA)

The DCA includes field samplings of water level, salinity, vegetation, surface elevation



Class	Study Area
Land	247
Water	<1
Total	248



Map ID: USGS-NWRC 2011-02-0050