


## CRMS Site 4218 Coastwide Reference Monitoring System (CRMS) 2008 Digital Image and Land-Water Classification

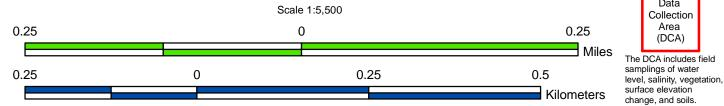
2008 Digital Image

2008 Land-Water Classification



Prepared by: U.S. Department of the Interior U.S. Geological Survey National Wetlands Research Center Lafayette, Louisiana Prepared for: Louisiana Coastal Protection and **Restoration Authority** New Orleans Field Office

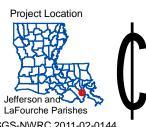
The land-water data were obtained from digital imagery (Z/I Imaging digital mapping camera) with 1-meter resolution, acquired October-November 2008. All areas characterized by emergent vegetation, upland, wetland forest, or scrub-shrub were classified as land, while open water, aquatic beds, and mudflats were classified as water.







2008 Land-Water Acreage Results	
Class	Study Area
Land	93
Water	155
Total	248



Map ID: USGS-NWRC 2011-02-0144