


CRMS Site 1965
Coastwide Reference Monitoring System (CRMS)
2005 Digital Image and Land-Water Classification





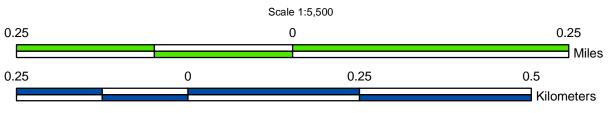


Prepared by:
U.S. Department of the Interior
U.S. Geological Survey
National Wetlands Research Center
Lafayette, Louisiana Prepared for:

Louisiana Coastal Protection and Restoration Authority Lafayette Field Office

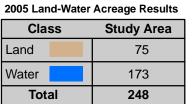
Data Source:

The land-water data were obtained from digital imagery (Z/I Imaging digital mapping camera) with 1-meter resolution, acquired October-November 2005. All areas characterized by emergent vegetation, upland, wetland forest, or scrub-shrub were classified as land, while open water, aquatic beds, and mudflats were classified as water.





The DCA includes field samplings of water level, salinity, vegetation, surface elevation change, and soils.







Map ID: USGS-NWRC 2012-02-0014