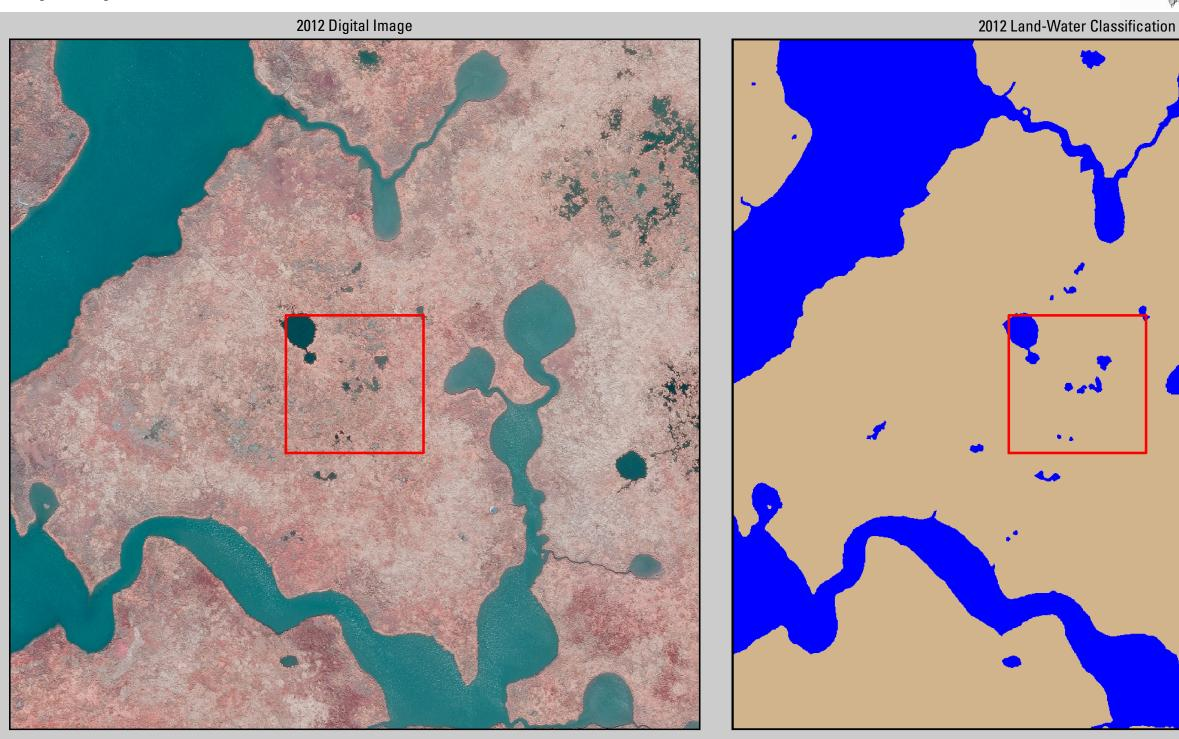
CRMS Site 529 Coastwide Reference Monitoring System (CRMS) 2012 Digital Image and Land-Water Classification

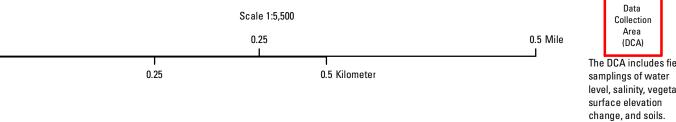


Prepared by: U.S. Department of the Interior U.S. Geological Survey National Wetlands Research Center Lafayette, Louisiana Prepared for: Louisiana Coastal Protection and **Restoration Authority** Lafayette Regional Office

The 2012 land-water data were obtained from digital imagery (Z/I Imaging digital mapping camera) with 1-meter resolution, acquired October 2012. All areas characterized by emergent vegetation, upland, wetland forest, or scrub-shrub were classified as land, while open water, aquatic beds, and mudflats were classified as water.

0

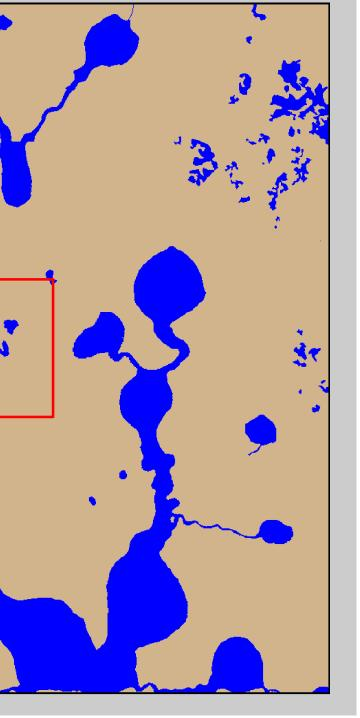
Data Information:











2012 Land-Water Acreage Results		
	Class	Study Area
	Land	189
eld	Water	59
ation,	Total	248



CRMS Series: 2014-02-0022