CRMS Site 2991


Coastwide Reference Monitoring System (CRMS)

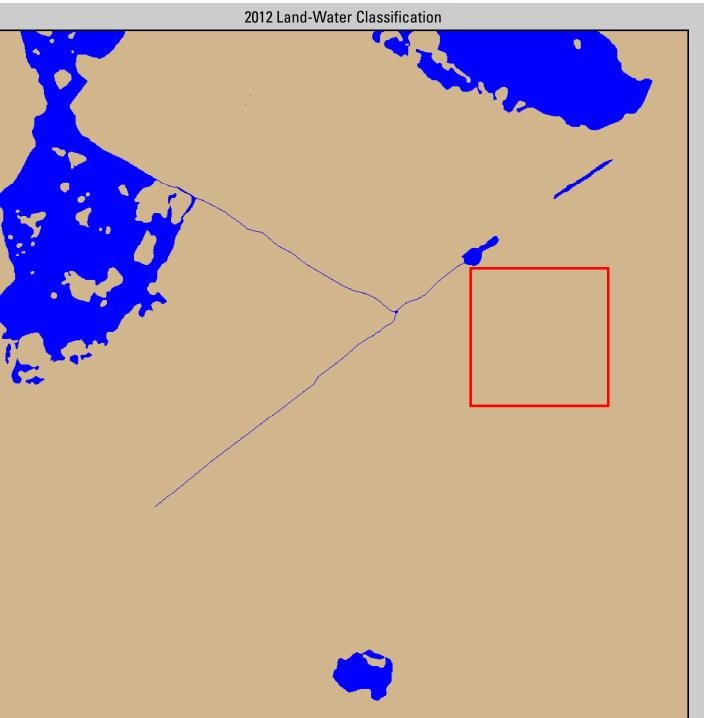








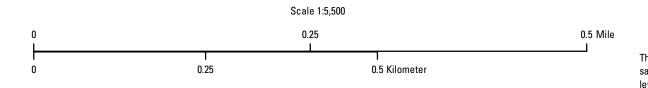




Prepared by: U.S. Department of the Interior U.S. Geological Survey National Wetlands Research Center Lafayette, Louisiana Prepared for: Louisiana Coastal Protection and Restoration Authority

Thibodaux Regional Office

Data Information: The 2012 land-water data were obtained from digital imagery (Z/I Imaging digital mapping camera) with 1-meter resolution, acquired October 2012. All areas characterized by emergent vegetation, upland, wetland forest, or scrub-shrub were classified as land, while open water, aquatic beds, and mudflats were classified as water.



Collection (DCA)

The DCA includes field samplings of water level, salinity, vegetation, surface elevation change, and soils.

2012 Land-Water Acreage Results	
Class	Study Area
and	222
Water	26
Total	248



CRMS Series: 2014-02-0229