

## CRMS Site 258 Coastwide Reference Monitoring System (CRMS) 2012 Digital Image and Land-Water Classification

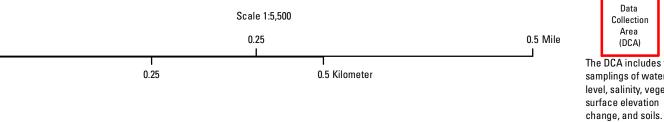


2012 Land-Water Classification



Prepared by: U.S. Department of the Interior U.S. Geological Survey National Wetlands Research Center Lafayette, Louisiana Prepared for: Louisiana Coastal Protection and Restoration Authority New Orleans Regional Office

Data Information: The 2012 land-water data were obtained from digital imagery (Z/I Imaging digital mapping camera) with 1-meter resolution, acquired October 2012. All areas characterized by emergent vegetation, upland, wetland forest, or scrub-shrub were classified as land, while open water, aquatic beds, and mudflats were classified as water.









2012 Land-Water Acreage Results		
	Class	Study Area
s field er etation,	Land	37
	Water	211
	Total	248

