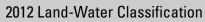
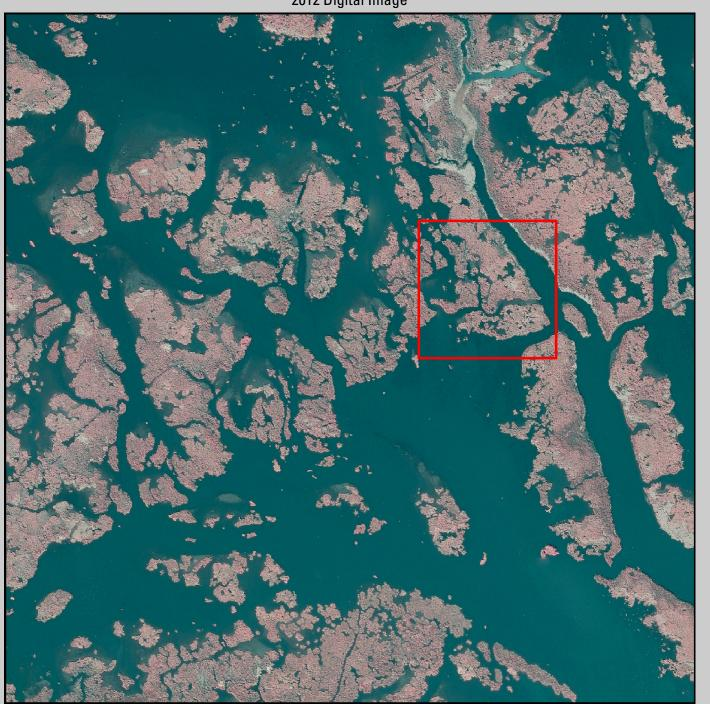
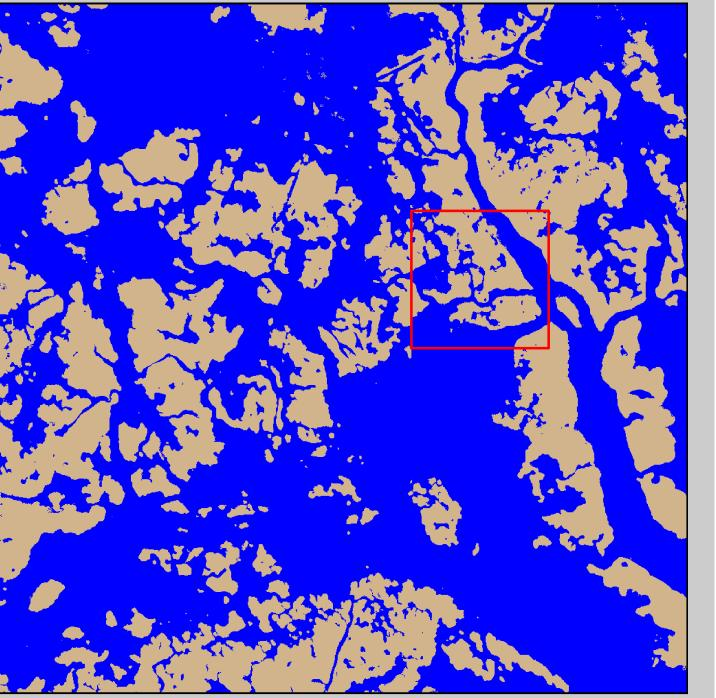
CRMS Site 4103 Coastwide Reference Monitoring System (CRMS) 2012 Digital Image and Land-Water Classification

2012 Digital Image





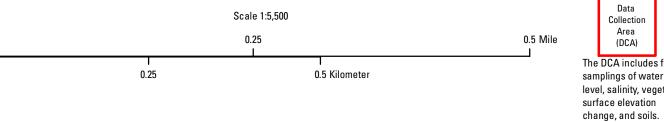


Prepared by: U.S. Department of the Interior U.S. Geological Survey National Wetlands Research Center Lafayette, Louisiana Prepared for: Louisiana Coastal Protection and Restoration Authority New Orleans Regional Office

The 2012 land-water data were obtained from digital imagery (Z/I Imaging digital mapping camera) with 1-meter resolution, acquired October 2012. All areas characterized by emergent vegetation, upland, wetland forest, or scrub-shrub were classified as land, while open water, aquatic beds, and mudflats were classified as water.

0

Data Information:









2012 Land-Water Acreage Results		
field r etation,	Class	Study Area
	Land	91
	Water	157
	Total	248

